




FINAL

NORTH OF WOOD STREET POST-REMEDIATION MONITORING

APRIL 2010 MONITORING EVENT

NEW BEDFORD HARBOR SUPERFUND SITE, OU #1

Contract No. W912WJ-09-D-0001-0010



Prepared For:

United States Army Corps of Engineers New England District 696 Virginia Road Concord, MA 01742

Prepared By:

Woods Hole Group, Inc. 81 Technology Park Drive East Falmouth, MA 02536

June 2010

FINAL

NORTH OF WOOD STREET POST-REMEDIATION MONITORING

APRIL 2010 MONITORING EVENT

NEW BEDFORD HARBOR SUPERFUND SITE, OU #1

Contract No. W912WJ-09-D-0001-0010

June 2010

Prepared for:

United States Army Corps of Engineers New England District 696 Virginia Road Concord, MA 01742

Prepared by:

Woods Hole Group, Inc. 81 Technology Park Drive East Falmouth MA 02536 (508) 540-8080

Table of Contents

EX	EXECUTIVE SUMMARYES-1					
1.0	INTRO	DDUCTION	. 1			
	1.1 NEW	BEDFORD HARBOR SUPERFUND SITE	. 1			
	1.2 NORT	TH OF WOOD STREET AREA	. 3			
	1.3 PROJE	ECT OBJECTIVES AND SCOPE	. 3			
2.0	METH	ODS	. 5			
	2.1 SEDIN	MENT CORE COLLECTION	. 5			
	2.1.1	River Sediments	. 5			
	2.1.2	Shoreline Soils	. 5			
	2.2 SEDIN	MENT CORE PROCESSING	. 6			
	2.3 POLY	CHLORINATED BIPHENYL ANALYSES	. 7			
	2.4 QUAL	ITY ASSURANCE/QUALITY CONTROL	. 7			
	2.4.1	Decontamination	. 7			
	2.4.2	Field-Based Quality Control Samples	. 8			
	2.4.3	Laboratory-Based Quality Control Samples	. 8			
3.0	RESUI	LTS	. 8			
	3.1 SEDIN	MENT AND SHORELINE SAMPLE COLLECTION	. 9			
	3.2 PHYS	ICAL CHARACTERISTICS	. 9			
	3.2.1	River Sediments	. 9			
	3.2.2	Shoreline Soils	. 9			
	3.3 POLY	CHLORINATED BIPHENYLS	11			
	3.3.1	River Sediments	11			
	3.3.2	Shoreline Soils	12			
	3.4 QUAL	ITY ASSURANCE/QUALITY CONTROL SAMPLES	12			
	3.4.1	Field Based Quality Control Samples	12			
	3.4.2	Laboratory Based Quality Control Samples	12			
4.0	DISCU	USSION	13			
	4.1 RIVE	R SEDIMENTS	13			
	4.2 SHOR	ELINE SOILS	17			
5.0	REFEI	RENCES	19			

APPENDIX A. APPENDIX B.		NORTH OF WOOD STREET CORE PHOTOGRAPHS AND FIELD LOGSA-1 ALPHA ANALYTICAL LABORATORIES REPORTS AND				
		List of Figures				
Figure 1. Figure 2.		map of New Bedford Harbor Superfund Site in Southeastern, MA 1 map of the North of Wood Street Area and April 2010 sample locations 4				
Figure 3.		PCBs in Core Samples from NWS Area in April 2010 (left-hand image vs northern stations, right-hand, southern)				
Figure 4. Figure 5.	Statio Syste	on specific trends in total PCBs for river sediments in NWS area 15 cm-wide trends in the average Total PCB concentration for river stations WS area				
Figure 6.		on-Specific Trends in Total PCBs for Shoreline Soils in NWS Area 18				
		List of Tables				
Table 1.	Sumi	mary of Samples Collected at NWS Area in April 2010 10				
Table 2.	Total	PCBs in Core Samples from NWS Area in April 2010 12				
Table 3. Table 4.		PCBs in river sediments at NWS area				
Table T.	1 Otal	1 CDs in Shorenic Dons at 14 W.b Filea				

EXECUTIVE SUMMARY

Environmental sampling and analysis was performed for the area north of the Wood Street Bridge (NWS) in April 2010 in support of remedial dredging activities at the New Bedford Harbor Superfund Site. In 2002–2003, as part of a site remediation, approximately 15,000 cubic yards of contaminated material was removed from the NWS area. The primary contaminants of concern in the NWS area are polychlorinated biphenyls (PCBs). The NWS area was remediated using a dry excavation method to eliminate the potential for sediment resuspension and recontamination. Annual investigations have been conducted since 2004 to assess the effectiveness of prior remediation and potential recontamination of this area due to sediment transport from unremediated areas. Post-remediation sampling conducted in 2004 identified a shoreline area in Acushnet that should have been included in the 2002–2003 clean-up but was inadvertently neglected; this area was remediated in 2005.

Twenty-one stations in the NWS area were sampled in April 2010, including twelve river sediment locations and nine marsh soil locations along the eastern and western shores of the Acushnet River. These stations were sampled at the direction of the USACE and have been sampled throughout the eight year history of the post-remediation monitoring program. River sediments were generally comprised of a layer of fine black silt and organic detritus underlain by sand, clay or silt. River sediments located closer to the shore and farther upstream were comprised of brown organic sand and silt underlain by gravel and/or sand. Shoreline soils were generally comprised of brown organic silt and sand underlain by sand or gravel, silt and sand.

The April 2010 sampling event took place after the New Bedford region and Acushnet River watershed experienced a series of extreme precipitation events in late March 2010. The combination of these storms caused historic flooding and record stages in regional rivers. Although hydrological measurements were not collected, it is likely that the Acushnet River experienced similar conditions. Multiple fallen trees, branches, and other debris were observed in the river channel during the sediment sample collection.

In 2010, analysis of total PCB concentrations in river sediment samples ranged from 0.23 milligrams per kilograms (mg/kg) to 21.23 mg/kg dry weight. These values are significantly lower than the concentrations observed during previous years of monitoring. The highest concentrations of total PCB (>10 mg/kg) were measured in sediment at stations in close proximity to the Wood Street Bridge, and towards the center of the river channel just south of a Combined Sewer Overflow (CSO). Total PCB concentrations in shoreline soil samples were all below the applicable recreational cleanup criteria (25 mg/kg) at all shoreline locations in 2010.

Sediment data from the 2003–2010 monitoring period reveal that total PCB concentrations in river sediment at the NWS area are spatially and temporally variable. The heterogeneous distribution of the PCB concentrations reflects the differences in bulk sediment characteristics and the highly dynamic nature of the system. Total PCB concentrations in 2003 were among the lowest measured during the 2003–2010 monitoring period; these concentrations are comparable to those observed in 2010.

However, this has not been the historical trend since total PCB concentrations were observed to increase during the five years following the remediation of the NWS area in the winter of 2002-2003. Although no analysis has been performed to support this hypothesis, the decrease in concentration of PCBs in both river and shoreline sediment samples collected in April 2010 may be attributed to a natural "flushing" of the NWS area by the high flow conditions experienced in the Acushnet River during late March 2010.

The fluctuation of PCB measurements between the nine sampling events is thought to be caused by the result of natural tidal processes transporting contaminated sediment from the upper harbor source area, countered by high spring river flows flushing contaminants down stream. Although the resuspension and transport of sediments is natural and unavoidable (e.g., tide and storms), the resuspension of contaminated sediment due to the New Bedford Superfund Site remediation activities is controllable. To that end, remediation dredging is performed using methods of minimal disturbance (e.g., hydraulic dredging), and a water quality monitoring program is used to ensure that excessive resuspension of sediment during remediation activities does not occur, or is limited. Annual sediment monitoring will continue at the NWS area as needed to assess the potential for recontamination from the unremediated harbor areas via natural and anthropogenic processes.

1.0 INTRODUCTION

1.1 NEW BEDFORD HARBOR SUPERFUND SITE

The New Bedford Harbor Superfund Site, located in Bristol County, Massachusetts, extends from the shallow northern reaches of the Acushnet River estuary south through the commercial harbors of New Bedford and Fairhaven and into 17,000 adjacent acres of Buzzards Bay (Figure 1). The City of New Bedford, located along the western shore of the Site, is approximately 55 miles south of Boston. New Bedford is currently home port to a large offshore fishing fleet and is a densely populated manufacturing and commercial center. By comparison, the eastern shore of New Bedford Harbor is predominantly residential, light commercial or salt marsh.

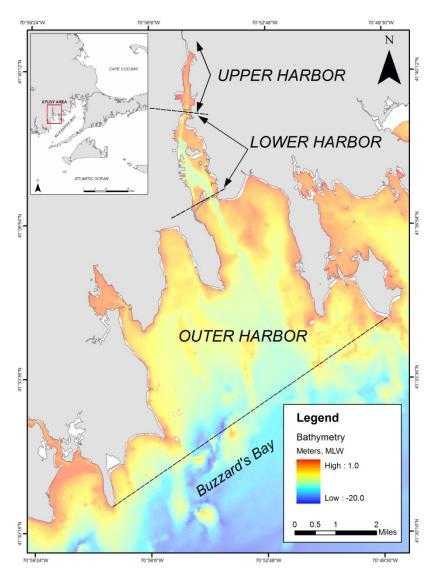


Figure 1. Basemap of New Bedford Harbor Superfund Site in Southeastern, MA

The Acushnet River's 16.5 square mile drainage basin discharges to New Bedford Harbor in the northern reaches of the Site, contributing relatively minor volumes of fresh water to the tidally influenced harbor (VHB, 1996). Numerous storm drains, combined sewer overflows (CSOs), industrial discharges, as well as smaller brooks and creeks also discharge directly to the Site. The upper and lower harbors are believed to be areas of net groundwater discharge. The estuary can be characterized as a shallow, well-mixed system.

Industrial and urban development surrounding the harbor has resulted in sediments becoming contaminated with high concentrations of many pollutants, notably polychlorinated biphenyls (PCBs) and heavy metals. Contaminant gradients within harbor sediments decrease from north to south. The source of the contamination has been attributed to two electrical capacitor manufacturing facilities that used PCBs between the 1940s and the 1970s. One facility, Aerovox Corporation, is located near the northern boundary of the Site, and the other, Cornell-Dubilier Electronics, Inc. is located just south of the New Bedford Harbor hurricane barrier. The two facilities are known to have discharged PCB-laden wastes either directly into the harbor or indirectly via discharges to the City's sewerage system.

Based on human health concerns and ecological risk assessments, the United States Environmental Protection Agency (USEPA) added New Bedford Harbor to the National Priorities List in 1983 as a designated Superfund Site. Through an Interagency Agreement between the USEPA and the United States Army Corps of Engineers, New England District (USACE NAE), the USACE is responsible for carrying out the design and implementation of remedial measures at the Site.

The Site has been divided into three geographic areas: the upper, lower and outer harbors, consistent with geographic features, basin morphology (Figure 1) and gradients of contamination. The Site is also defined by three state-sanctioned fishing closure areas extending approximately 6.8 miles north to south and encompassing approximately 18,000 acres in total. The upper harbor comprises approximately 187 acres, with current sediment PCB levels ranging from below detection to approximately 4,000 parts per million (ppm). Prior to the removal of the most contaminated hot spot sediments in 1994 and 1995, as part of EPA's first cleanup phase, sediment PCB levels were reported higher than 100,000 ppm in the upper harbor. The boundary between the upper and lower harbor is the Coggeshall Street Bridge; at this point the harbor is constricted to a width of approximately 100 feet. The lower harbor comprises approximately 750 acres, with current sediment PCB levels ranging from below detection to over 100 ppm. The boundary between the lower and outer harbor is the 150 foot wide opening of the New Bedford hurricane barrier. The hurricane barrier was constructed in the mid-1960s. Sediment PCB levels in the outer harbor are generally low, with only localized areas of PCBs in the 50 – 100 ppm range near the Cornell-Dubilier plant and the New Bedford sewage treatment plant's outfall pipes (the most contaminated sediments in the outer harbor were capped in 2005). The southern extent of the outer harbor is a line mapped from Rock Point (the southern tip of West Island in Fairhaven), southwesterly to Negro Ledge, and then southwesterly to Mishaum Point in Dartmouth (Figure 1).

The remediation of the Site involves the excavation and dredging of approximately 900,000 cubic yards of PCB-contaminated sediment. The majority of the contaminated material is being removed by a hydraulic dredge that pumps a spoils-slurry to the project's Sawyer Street facility where it is mechanically processed to remove all sand, gravel, and debris. The remaining silt and clay slurry is then pumped to the Area D Dewatering Facility located on Herman Melville Boulevard where it is mechanically dewatered and transported off-site for disposal.

1.2 NORTH OF WOOD STREET AREA

Located at the far northern end of the Upper Harbor is the North of Wood Street (NWS) area. This location was prioritized for restoration activities based on the high levels of PCB contamination (especially in intertidal and shoreline areas) and the proximity to shoreline residential and recreational land use areas. The NWS area includes in-river sediments and marsh soils on the eastern and western shores of the river. The NWS study area extends from approximately 250-ft south of the Wood Street bridge to approximately 0.25 miles north of the bridge.

Sediments and marsh soils at the NWS area previously had PCB concentrations as high as 46,000 mg/kg. The 1998 ROD clean-up criteria that apply to the NWS area are: 1 mg/kg for residential shoreline areas, 10 mg/kg for sub-tidal sediments and mudflats, 25 mg/kg for the top foot of recreational land use shoreline soils and 50 mg/kg for shoreline soils deeper than the top foot in residential and recreational land use areas.

In the winter of 2002-2003 approximately 15,000 cubic yards of material was removed from the NWS area. The site was remediated using temporary dams and pumps to divert river water around the site. This allowed excavation activities to be conducted on dry sediments and soils, thus eliminating the potential for sediment resuspension and recontamination. Clean fill was used to restore the river banks, but sub-tidal areas were left at the depth of excavation (i.e., not backfilled). Marsh and upland vegetation was planted above the low water line to stabilize and restore the shoreline. In August of 2004 post-remediation sampling revealed elevated PCB concentrations on the eastern shoreline of the NWS area, and in certain sub-tidal locations. Elevated concentrations were found above the high tide line suggesting that incomplete remediation was a more likely cause than recontamination from in-river sources. Additional remediation and restoration efforts were conducted in December 2005 to remove the remaining contamination. Samples collected before and after this effort showed an improvement in shoreline PCB concentrations (ENSR, 2006). Additional sampling was conducted in 2006, 2007, and 2008.

1.3 PROJECT OBJECTIVES AND SCOPE

Sampling occurs on an annual, or as needed basis as part of an environmental monitoring program coordinated with the New Bedford Harbor Superfund Site. The objective of the NWS monitoring program is to assess the potential recontamination of this previously remediated area due to sediment transport from unremediated areas or from areas undergoing active remedial dredging. Twenty-one (21) locations have historically been sampled in the NWS area, including 12 sediment stations in the river, 6 soil locations in

the remediated marsh area on the east side of the river south of River View Park, and 3 shoreline stations on the lumber yard site on the west side of the river (Figure 2). These 21 stations were sampled in April 2010 as part of the 2009 Environmental Monitoring, Sampling, and Analysis of the New Bedford Superfund Site performed by Woods Hole Group under contract to the USACE.



Figure 2. Basemap of the North of Wood Street Area and April 2010 sample locations

2.0 METHODS

Methods used to collect and analyze sediment samples are summarized below and described in detail in the project Field Sampling Plan (Woods Hole Group 2009A) and Quality Assurance Project Plan (Woods Hole Group 2009B). Twenty-one (21) locations were sampled in 2010, including 12 sediment stations in the river and 9 soil stations located at recreational land use shoreline soil areas along the east and west side of the river (Figure 2). To allow accurate comparisons over time, station locations were chosen based on locations sampled previously in 2006, 2007, and 2008.

2.1 SEDIMENT CORE COLLECTION

All locations for the collection of sediment cores were approved by the USACE and USEPA. Locations were provided in Massachusetts State Plane Mainland coordinates, and were converted into latitude and longitude using the program Corpscon 6. The WHG navigation system required all waypoints to be entered in geographic coordinates. Actual samples locations were recorded in geographic coordinates on the sediment sampling field logs and reentered into Corpscon 6 to convert the actual coordinates back into Massachusetts State Plane Mainland coordinates.

2.1.1 River Sediments

Sediment cores were collected with a push-core sampling device and a 2 5/8 inch inner diameter clear polycarbonate core barrel. A piston assembly inside the core barrel was used to create suction, thereby preventing excessive compaction during penetration and loss of sediment from the bottom of the barrel during recovery. In all cases, a one foot core was targeted.

The piston assembly was positioned just inside the leading end of the core liner and the piston line was held loosely on deck. The coring assembly was lowered into the water until the leading end of the core bore barrel was positioned at the sediment-water interface. At this point, the piston attachment line was then tied off securely on the deck, fixing the elevation of the piston assembly and creating a suction point at the sediment-water interface. During core barrel retrieval the piston line was held tight to maintain suction in the barrel and to overcome the suction holding the penetrated core barrel in place. Upon recovery of the core onto the survey vessel, the bottom end of the barrel was capped with a plastic end cap. After a gross decontamination of the coring device using site water, the core liner was removed from the socket, the piston was removed from the core liner, and the top of the core liner was fitted with a plastic end cap.

2.1.2 Shoreline Soils

Shoreline soil samples were collected in a 2 5/8 inch inner diameter clear polycarbonate core barrel inserted into a soil auger. When sampling with the soil auger, the auger head was pushed and rotated into the sediment until the depth of auger barrel was reached, approximately 6 inches. The collected sediment was removed from the auger by placing a core liner at the top of the auger barrel. The auger was then inverted, placing the sediment into the capped core liner. If necessary, a cleaned spoon was used to push the soil into the liner. This process was repeated until the required core depth was reached, at

least one foot. Both ends of the core barrel were capped and the core was stored vertically for transport to the lab trailer.

2.2 SEDIMENT CORE PROCESSING

Sample collection data, including collection date and time, station coordinates, and sample ID, were documented on Sediment Sampling Log forms (Appendix A). Acceptable cores were brought back to the field laboratory at the Sawyer Street facility for documentation, internal inspection, and subsampling. The internal inspection process included: 1) the splitting open of the core barrel, 2) archival photography, and 3) a geological description of the core, where the transitions between each type of sediment were recorded on a log sheet.

To begin internal inspection, each core barrel was placed into a clean 4 inch gutter and split by cutting along the entire length of the polycarbonate barrel with power shears. Cuts were made on opposite sides of the core barrel, 180 degrees apart. A clean piece of stainless steel wire (18 gauge) was used to slice through the middle of the barrel, using the two cuts in the barrel as guidelines. Care was used to prevent the wire from pulling obstructions (shells, rocks) down the core barrel and potentially mixing sediment layers. After splitting, the cores were rolled 90 degrees and separated. Following separation, the core was photographed (Appendix A). Each photograph contains the following elements in the frame:

- The sediment core;
- A tape measure or equivalent marked in decimal feet parallel to length of the core;
- A whiteboard or equivalent was placed next to the core with the following written information:
 - o Sample ID an alpha numeric code that identifies sample matrix, sampling year, station location, and depth interval sampled
 - o Sample Date
 - o Length of core

After photo documentation was complete, the core was geologically described by a trained sedimentologist (codes for types/colors). Textural descriptions were performed. Color descriptions followed the Munsell color classification. Material type, color, consistency, particle size, and odor, was documented on the Sediment Sampling Log forms (Appendix A). Each core was then subsampled for chemical analysis. Two 6-inch composite subsamples were taken from each core, homogenized, and placed into sample containers. The sample from the 0.0-0.5 foot interval was submitted for PCB analysis. The sample from the 0.5-1.0 foot interval was archived until further notice by the USACE. Samples were collected into pre-cleaned, 8-oz glass jars with Teflon lined lids. All samples were held on ice while in the field and then sent to Alpha Analytical Laboratories for PCB congener (NOAA 18) analysis or archiving.

2.3 POLYCHLORINATED BIPHENYL ANALYSES

The methods used by the laboratory have been summarized below and more detail can be found in detail in Alpha Analytical Laboratories SOP O-012 and the USEPA's SOP EIA-FLDPCB2 in the Quality Assurance Project Plan (Woods Hole Group 2009B).

Upon sample preparation an aliquot of a well mixed, homogeneous sediment sample is accurately measured for sample preparation. Generally, 5 grams of sediment is extracted from a 30 g field sample. The New Bedford Harbor QAPP requires 30 g of field sample sediment for extraction by Method 3540C Soxhlet Extraction, which is air dried to a minimum of >50% solids and generally >90% solids. The sample is spiked with surrogate compounds and then extracted using methylene chloride. The extract is dried and exchanged to hexane during sample concentration. After extraction, clean-up techniques are applied as necessary. The extract may be treated with Florisil (3620B) or GPC (3640A) for hydrocarbon and lipid removal, and copper (3660B) for sulfur removal. The extract is exchanged into hexane and concentrated to the appropriate volume, generally 10mL, and transferred for analysis. Prior to analysis, the extract is cleaned with sulfuric acid (3665A). Alternatively, this method can be employed for lower detection limits by decreasing the final volume to 1-5mL.

After clean-up and re-concentration, the extracts are analyzed on a gas chromatograph (GC) which is fitted with two capillary columns of differing polarities each employing separate detectors. This process follows a modified USEPA Method 8082 (WHG 2009B). The extracts of PCB Congeners are spiked with internal standards (IS) prior to analysis. The target analytes are resolved on each column and detected using an electron capture detector (ECD). Analytes are introduced into the GC/ECD by injecting a known volume of the calibration standards, quality control samples, and sample extracts into the GC which is temperature and flow programmed to separate the analytes. Identification of the target analytes is accomplished by confirming a target hit on two dissimilar columns using Retention Time (RT) and Pattern Recognition (PR). Concentrations are calculated from the ECD response using internal standard techniques. Sample results were reported in micrograms per kilogram (µg/kg) for the individual congeners.

For each batch of 20 or fewer samples, a laboratory method blank, LCS/LCSD, MS and MSD was processed and analyzed with the field samples.

PCB congener results are reported in mg/kg dry weight and to two significant figures in this report. Concentrations of total PCB were calculated using the congener results. Total PCB was calculated as the sum of the 18 NOAA congeners multiplied by the project-specific regression factor of 2.6. A value of zero (0) was used in the summation for non-detects.

2.4 QUALITY ASSURANCE/QUALITY CONTROL

2.4.1 Decontamination

All of the sampling equipment was decontaminated prior to use in the field and between stations to prevent cross-contamination. The decontamination procedure specified in EPA Region II, CERCLA Quality Assurance Manual from October 1989, Revision 1 (WHG 2009B) was implemented prior to each station for sampling equipment that came into direct contact with the media to be sampled (e.g., PONAR grab sampler, stainless steel bowls, spoons, etc.). The EPA Region II procedures used for decontamination are summarized below (solvents used during decontamination activities were collected and stored for disposal at the laboratory):

- 1) Rinse with tap water or site water for gross decontamination
- 2) Clean with non-phosphate soap (Liquinox) and tap water
- 3) Rinse with Milli-Q or deionized water
- 4) Rinse with Acetone^a
- 5) Let air-dry
 - ^a Used if oily contamination is apparent and only on metal/stainless steel surfaces.

2.4.2 Field-Based Quality Control Samples

One replicate or field duplicate sediment sample was collected during the April 2010 sampling event. The replicate sample was collected adjacent to the field sample collected at Station 033 (within ~4 feet). The purpose of this sample was to ensure that field procedures did not affect the quality of the data. Field duplicates samples are used to evaluate the sampling procedure and analytical precision. The sample was collected using the same techniques, and were handled, containerized, preserved, stored and transported in the same manner as field samples. An equipment blank sample was also collected. This sample was collected by pouring laboratory quality deionized water through the cleaned auger between two sample collections. Analyzing this sample verified that decontamination methods were adequate. All field-based QC samples were analyzed by the same laboratory.

2.4.3 Laboratory-Based Quality Control Samples

A routine suite of laboratory-based quality control (QC) samples were prepared with each set of field samples to evaluate data quality in terms of accuracy and precision. Quality control samples for PCB analysis included one procedural blank (also called a method blank or procedural method blank), one laboratory control sample (LCS), one matrix spike (MS) and one matrix spike duplicate (MSD) for each batch of 20 or fewer samples. In addition, a QA split sample was sent to ESS laboratory in Rhode Island for comparison to the AAL analyzed field sample at Station 039. The QA split sample from Station 039 was analyzed and reported in the same manner as all AAL analyzed samples. The QA split sample result from the ESS Laboratory was reported to the USACE Project Chemist, Mark Koenig.

3.0 RESULTS

Results from the 2009-2010 NWS sediment monitoring activities are described below. Complete field data collection and description logs, and digital photographs of the split cores are provided in Appendix A. Analytical reports from AAL are provided in Appendix B.

3.1 SEDIMENT AND SHORELINE SAMPLE COLLECTION

Twenty one (21) locations were sampled from the NWS area in April, 2010 (Figure 3). A total of 13 surface sediment samples (12 field samples + 1 field duplicate) were collected from the Acushnet River (Figure 3). A total of nine shoreline soil samples were also collected; six samples were collected from the eastern shoreline and three from the western shoreline (Figure 3). Sample collection data, including station ID, sample IDs, sample type, and station coordinates are summarized in Table 1. All samples were collected on April 6, 2010 and split open for internal description and subsampling on April 7, 2010.

No major issues were encountered during samples collection. Some difficulties arose sampling select in-river stations due to debris or rock (large gravel and cobbles) fouling sediment core penetration, therefore target locations had to be adjusted slightly in order to collect an acceptable core sample. Multiple fallen limbs and branches were observed in the river channel, likely a result of the storm events that affected the New Bedford area in the weeks before the NWS sampling effort. Many of the in-river push core samples contained a surface layer of fresh organic debris, mainly composed of leafy vegetation material, which may have been transported and deposited as a result of extreme precipitation events in March 2010.

3.2 PHYSICAL CHARACTERISTICS

River sediments and shoreline soils were visually characterized and physical characteristics, including material type, color, consistency, particle size, and odor, are documented on the Sediment Sampling Log forms provided in Appendix A. Digital photographs of the cores are also provided in Appendix A.

3.2.1 River Sediments

The physical characteristics of surface sediments collected at most river stations were similar, and were characterized by a thin layer of fine black silt with organic debris underlain by sand, clay or silt. The physical characteristics of sediment located closer to the shoreline and farther upstream were different compared to in-river sediment locations. For example, Stations 010 and 016, located at the northern boundary of the NWS area, were comprised of fine to coarse, grey-brown sand and gravel.

3.2.2 Shoreline Soils

Soils located along the western shore were generally comprised of firm brown organic material with sand and gravel. Soils located along the eastern shore were generally comprised of fine to coarse, brown organic silt and sand underlain by gravel, silt and sand. Shoreline soils at stations NWS-33, NWS-34, and NWS-37 had a more uniform composition within the top one foot.

Table 1. Summary of Samples Collected at NWS Area in April 2010

Station	Sample ID	Sample Type	Easting (NAD83 MA ft)	Northing (NAD83 MA ft)	
C009-010	S-10A-C001-0-0.5 S-10A-C001-0.5-0.9	river sediment	2709125.372	815354.614	
C009-016	S-10A-C002-0-0.5 S-10A-C002-0.5-0.9	river sediment	2708937.417	815401.429	
C009-023	S-10A-C003-0-0.5 S-10A-C003-0.5-1.0	river sediment	2708816.017	815411.365	
C009-028	S-10A-C004-0-0.5 S-10A-C004-0.5-1.0	river sediment	2708706.639	815403.006	
C009-030E	S-10A-C005-0-0.5 S-10A-C005-0.5-1.0	shoreline soil	2708683.000	815498.784	
C009-030W	S-10A-C006-0-0.5 S-10A-C006-0.5-1.0	shoreline soil	2708651.701	815362.403	
C009-033	S-10A-C007-0-0.5 S-10A-C007-0.5-1.0	river sediment	2708615.604	815412.735	
C009-033 REP	S-10A-C007-0-0.5REP S-10A-C007-0.5-1.0REP	river sediment	2708615.636	815417.287	
C009-038	S-10A-C008-0-0.5 S-10A-C008-0.5-1.0	river sediment	2708518.217	815381.528	
C009-039	S-10A-C009-0-0.5 S-10A-C009-0.5-1.0	river sediment	2708512.331	815408.887	
C009-040	S-10A-C010-0-0.5 S-10A-C010-0.5-0.9	river sediment	2708512.673	815458.970	
C009-048	S-10A-C011-0-0.5 S-10A-C011-0.5-1.0	river sediment	2708390.900	815414.270	
C009-049	S-10A-C012-0-0.5 S-10A-C012-0.5-1.0	river sediment	2708403.388	815464.270	
C009-055	S-10A-C013-0-0.5 S-10A-C013-0.5-1.0	river sediment	2708263.707	815465.225	
C009-062	S-10A-C014-0-0.5 S-10A-C014-0.5-1.0	river sediment	2708167.222	815566.056	
09-NWS-33	S-10A-C015-0-0.5 S-10A-C011-0.5-1.0	shoreline soil	2709040.193	815332.431	
09-NWS-34	S-10A-C016-0-0.5 S-10A-C016-0.5-1.0	shoreline soil	2708924.835	815337.772	
09-NWS-35	S-10A-C017-0-0.5 S-10A-C017-0.5-1.0	shoreline soil	2708755.939	815507.391	
09-NWS-36	S-10A-C018-0-0.5 S-10A-C018-0.5-1.0	shoreline soil	2708762.075	815516.455	
09-NWS-37	S-10A-C019-0-0.5 S-10A-C019-0.5-1.0	shoreline soil	2708683.249	815535.207	
09-NWS-38	S-10A-C020-0-0.5 S-10A-C020-0.5-1.0	shoreline soil	2708816.639	815502.423	
09-NWS-39	S-10A-C021-0-0.5 S-10A-C021-0.5-1.0	shoreline soil	2708822.743	815506.934	

3.3 POLYCHLORINATED BIPHENYLS

All NWS core samples were analyzed for the NOAA 18 PCB congeners. Determination of the total PCB congener concentration was calculated as the sum of the NOAA 18 congeners, multiplied by the site-specific regression factor of 2.6. A value of zero (0) was used in the case of non-detects. Total PCB concentrations are summarized in Table 2 and displayed in Figure 3. Complete laboratory analytical data are provided in Appendix B.

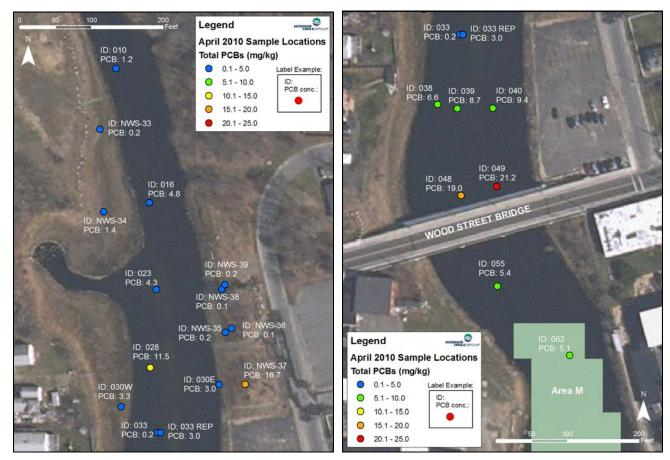


Figure 3. Total PCBs in Core Samples from NWS Area in April 2010 (left-hand image shows northern stations, right-hand, southern)

3.3.1 River Sediments

Total PCB concentrations in river sediment samples ranged from 0.23 mg/kg to 21.13 mg/kg. The highest concentrations of total PCBs (>10 mg/kg) were measured in surface sediment samples from Stations 048, 049 and 028, located towards the center of the river channel. Lower concentrations of total PCBs were measured in sediment samples collected closest to the shoreline and farthest upstream (Figure 3). Low concentrations of PCBs were also measured in sediment collected from the 2009 Dredge Area M, at station 062.

Table 2. Total PCBs in Core Samples from NWS Area in April 2010

	River Sediment	Shoreline Soil			
Station ID	Sample ID	Total PCBs (mg/kg)	Station ID	Sample ID	Total PCBs (mg/kg)
C009-010	S-10A-C001-0-0.5	1.20	C009-030E	S-10A-C005-0-0.5	2.98
C009-016	S-10A-C002-0-0.5	4.80	C009-030W	S-10A-C006-0-0.5	3.30
C009-023	S-10A-C003-0-0.5	4.29	09-NWS-33	S-10A-C015-0-0.5	0.18
C009-028	S-10A-C004-0-0.5	11.52	09-NWS-34	S-10A-C016-0-0.5	1.36
C009-033	S-10A-C007-0-0.5	0.23	09-NWS-35	S-10A-C017-0-0.5	0.15
C009-033 REP	S-10A-C007-0-0.5REP	3.01	09-NWS-36	S-10A-C018-0-0.5	0.10
C009-038	S-10A-C008-0-0.5	6.64	09-NWS-37	S-10A-C019-0-0.5	16.72
C009-039	S-10A-C009-0-0.5	8.66	09-NWS-38	S-10A-C020-0-0.5	0.06
C009-040	S-10A-C0010-0-0.5	9.35	09-NWS-39	S-10A-C021-0-0.5	0.16
C009-048	S-10A-C011-0-0.5	18.97			
C009-049	S-10A-C012-0-0.5	21.23			
C009-055	S-10A-C013-0-0.5	5.43			
C009-062	S-10A-C014-0-0.5	5.11			

3.3.2 Shoreline Soils

Total PCB concentrations in the shoreline soils ranged from 0.06 mg/kg to 16.72 mg/kg. The highest concentration of total PCBs was measured in the soil from Station NWS-37, located on the eastern shore (Figure 3). This station also had higher than average concentrations of total PCBs in 2008 (4.5 mg/kg). The other shoreline samples contained less than 4 ppm total PCBs, and all shoreline soils were well within the 25 ppm PCB concentration limit for recreational areas.

3.4 QUALITY ASSURANCE/QUALITY CONTROL SAMPLES

3.4.1 Field Based Quality Control Samples

Quality assurance/quality control samples were collected in the field to ensure that field methods did not affect the quality of the data. The field replicate sample was analyzed to evaluate the sampling procedure and analytical precision. The replicate sample had a higher concentration of total PCBs than the field sample: 3.01 mg/kg in the replicate (033-REP) compared to 0.23 mg/kg in the field sample (033). This discrepancy is likely based on the spatial heterogeneity of the harbor sediments. The replicate core sample was collected approximately 10 feet from the field sample core. The equipment blank sample collected from the auger after decontamination between sample collections was analyzed containing 0.00 $\mu g/L$ of the NOAA 18 PCB congeners.

3.4.2 Laboratory Based Quality Control Samples

Laboratory-based QC results are reported with the sample data in Appendix B of this report. Results from the analysis of laboratory-based QC samples for PCBs were evaluated against the project measurement quality objectives for accuracy and precision, as defined in the project QAPP (WHG 2009B). The evaluation is summarized in the QA/QC narrative of the AAL reports (Appendix B). Overall, results from the laboratory-

based QC samples for all tests parameters indicate that the laboratory methods were in control and the data is usable.

4.0 DISCUSSION

Several investigations have been conducted as part of the NWS monitoring program to characterize PCB contamination in the area since remediation activities were conducted in 2002-2003 (TTFW, 2004). A confirmatory sampling event was conducted by Tetra Tech FW, Inc. immediately following the remediation in February 2003. ENSR conducted four sampling events in the area to evaluate changes in river sediment PCB concentrations that may have occurred due to seasonal influence and/or dredging and other remediation activities. The ENSR sampling events occurred in August 2004, May 2005, September 2005, and January 2006. Additionally, Battelle conducted sampling events in November 2006, November/December 2007, and November/December 2008 to further assess potential recontamination of the NWS area. The NWS sample collection that occurred in April 2010 was the ninth event since remediation.

Long-term monitoring data indicate that total PCB concentrations are spatially and temporally variable in river sediments, whereas shoreline soil concentrations are not.

4.1 RIVER SEDIMENTS

Total PCB concentrations measured in river sediments at the NWS area between 2003 and 2010 are summarized in Table 3. Station-specific concentrations and system-wide averages of total PCBs between 2003 and 2010 (if applicable) are plotted in Figures 4 and 5, respectively. The system-wide average concentration was calculated as the average Total PCB concentration across all stations within a given sampling event. Sediment data from the 2003–2010 monitoring period show that total PCB concentrations in river sediment at the NWS area are spatially and temporally variable (Figures 4 and 5), which makes it difficult to discern clear trends in the data.

The lowest concentrations of total PCB in river sediment were measured in 2003, immediately following the remediation of the NWS area in the winter of 2002-2003. A post-remediation increase in total PCB concentrations was observed in 2004. Post-remediation levels in 2010 have decreased at most stations and are similar to the initial post-remediation analytical results from 2003. The increase between 2003 and 2007 was small (13-17 mg/kg) at some stations (C007-016, 023, 040, 049, 062) and larger (42-269 mg/kg) at other stations (C007-028, 033, 038, 039, 048, and 055). Post-remediation, the system-wide average concentrations of total PCBs in sediment at the NWS area have ranged between 3.7 mg/kg in 2003, to 63.9 mg/kg in 2007.

Table 3. Total PCBs in river sediments at NWS area

	Total PCBs (mg/kg)								
Station ID	Jan/Feb 2003	Aug 2004	May 2005	Sept 2005	Jan 2006	Nov 2006	Nov/Dec 2007	Nov/Dec 2008	Apr 2010
C009-010	6.1 (D)	20	-	81	0.99	2.4	4.5	2.3	1.20
C009-016	4.6 (D)	13	-	18	16	15	29/30	29	4.80
C009-023	8.3 (D)	22	3.8	2	6.6	8.5	23	44/51 ^b	4.29
C009-028	0.49 (DU)	63	9.8	0.22	11	18	78	76	11.52
C009-030E	-	-	-	0.7	88	0.72	0.44	1.1	2.98
C009-030W	-	-	-	0.4	5.2	0.16	0.4	0.98	3.30
C009-033	0.39 (DU)	64	22	1.1	17	93	120	74	0.23/3.01 ^a
C009-038	0.45 (DU)	36	-	4.7	8.6	1.8	68	33	6.64
C009-039	0.54 (DU)	64	4.6	-	-	13	270	140	8.66
C009-040	2.9 (D)	72	79	73	190	47	20	24	9.35
C009-048	0.43 (DU)	23	9	-	-	100	43	46	18.97
C009-049	12 (D)	160	36	5.9	3.9	12	25	23/26 ^b	21.13
C009-055	0.42 (DU)	61	-	7	20	9.6	190	180/150 ^a	5.43
C009-062	7.4 (D)	19	-	0.87	1.3	40	23	58	5.11

D: result from dilution analysis; U: non detects = detection limit reported (ENSR)

a – result for field replicate sample

b – total PCB result based on homologue analysis

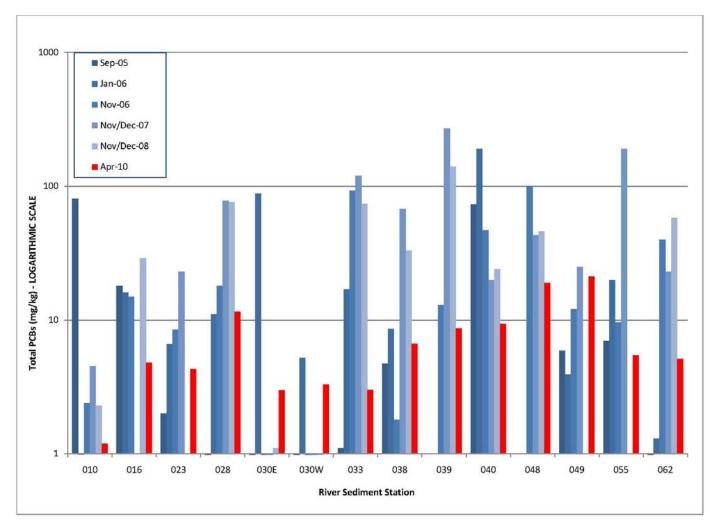


Figure 4. Station specific trends in total PCBs for river sediments in NWS area

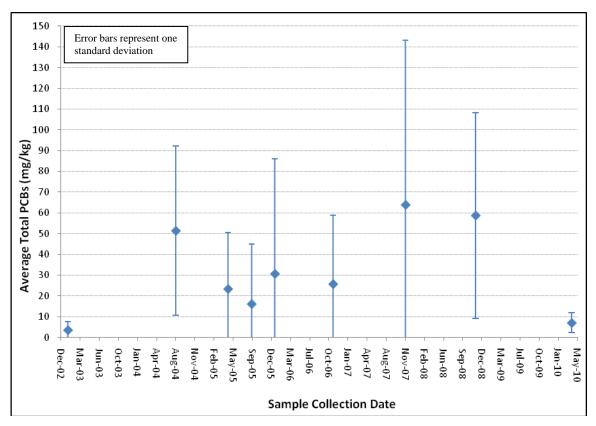


Figure 5. System-wide trends in the average Total PCB concentration for river stations in NWS area

The February 2003 confirmatory sampling dataset serves as the post-remediation baseline for PCB contamination levels in subsequent sampling events to be compared against. Statistical analysis of variance (ANOVA) indicates that post-remediation monitoring data from all sampling events, except September 2005 and April 2010, are significantly higher than the concentrations observed immediately following remediation in February 2003. The post-remediation increase could have resulted from contaminant transport from the upper harbor during dredging activities (or from transport during non-dredging times). However, remediation activities during the 2009 season were in closest proximity to the NWS area and the 2010 data indicate that Total PCB concentrations in river sediments decreased significantly from 2008. Although no analysis has been performed to support this hypothesis, the decrease in concentration of total PCBs in both river and shoreline sediment samples collected in April 2010 may be attributed to a natural "flushing" of the NWS area by the extremely high flow conditions experienced in the Acushnet River during late March 2010. The high flow conditions in the river were caused by extreme rainfall totals in the Acushnet River watershed over the course of 2–3 days. For example, the cumulative rainfall totals between 14:00 Sunday March 28, and 08:00 Wednesday March 31 (66 hours), were 5.27, 6.05, and 7.12 inches at New Bedford, Acushnet, and Taunton, respectively (NOAA, 2010). Despite the significant decrease in Total PCB concentration, a sediment trap study conducted during the 2009 dredge season indicated that PCBs are actively transported and deposited in the NWS area during the active dredge season, and during periods of inactivity.

Independent of the processes controlling contaminant distribution, the 2010 dataset indicates that the NWS area presently contains Total PCB concentrations comparable to those observed following the remediation of the area in 2003.

4.2 SHORELINE SOILS

Total PCB concentrations in shoreline soils are summarized in Table 4 and plotted in Figure 6. Analytical results of PCB concentrations from post-remediation sampling conducted in 2006, 2007, 2008 and 2010 suggest that the remediation was effective, and has been maintained. Total PCB concentrations, at all sampling stations, have consistently measured below the 1998 ROD criteria of 25 mg/kg for recreational shoreline land use in the soil north of Wood Street.

Table 4. Total PCBs in Shoreline Soils at NWS Area

Station ID	Total PCBs (mg/kg)						
Station ID	Nov 2006	Nov 2007	Nov 2008	Apr 2010			
Western Shoreline							
09-NWS-33	0.014	0.089	0.19	0.18			
09-NWS-34	3.4	7.4	0.2	1.36			
Eastern Shoreline							
09-NWS-35	0.27	0.19	0.67	0.15			
09-NWS-36	0.14	0.31	0.18	0.10			
09-NWS-37	0.35	4.5	0.13	16.72			
09-NWS-38	0.15	0.26	0.076	0.06			
09-NWS-39	0.082	$0.035/0.06^{a}$	0.14	0.16			

a – result for field replicate sample

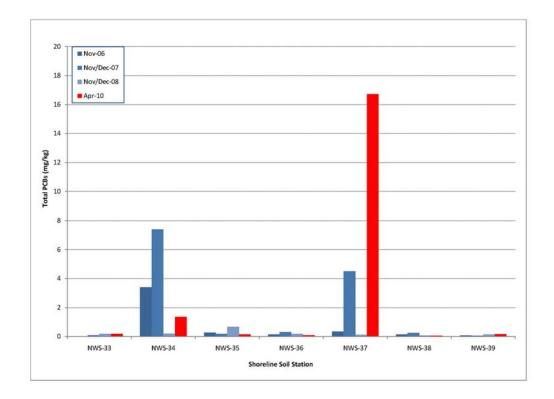


Figure 6. Station-Specific Trends in Total PCBs for Shoreline Soils in NWS

Area

Substantive changes in shoreline PCB concentrations between 2006 and 2010 were not observed, except at station NWS-34, and at station NWS-37 where the concentration increased by an order of magnitude in 2010 compared to 2008 and 2006 results. The monitoring data indicate that concentrations of total PCBs in shoreline soils have been uniformly low both spatially and temporally, except at stations NWS-34 and NWS-37.

Annual sediment monitoring will continue at the NWS area as needed to assess the potential for recontamination from the unremediated harbor areas via anthropogenic disturbances and natural sediment transport processes.

5.0 REFERENCES

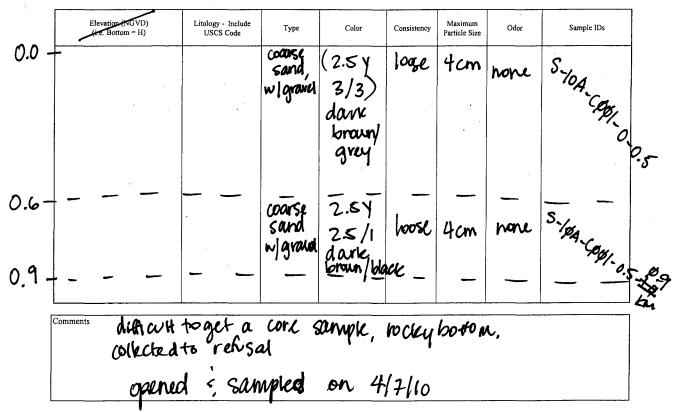
- ENSR Corporation. 2006. 2005. Monitoring Summary Report; North of Wood Street Area Sampling. Prepared Under USACE Contract No. Dacw33-00-D-0003 Task 012. U.S. Army Corps of Engineers New England District Concord, Massachusetts. March.
- NOAA. 2010. http://www.hpc.ncep.noaa.gov/discussions/nfdscc1.html. Storm Summary Message. The Hydrometeorological Prediction Center. Camp Springs, MD.
- Tetra Tech FW, Inc. 2004. North of Wood Street Confirmatory Sampling Report, New Bedford Harbor Superfund Site. August.
- Woods Hole Group. 2009A. Environmental Monitoring, Sampling and Analysis Water Quality Monitoring Field Sampling Plan. New Bedford Harbor Superfund Site, New Bedford, MA. Prepared under Contract W912WJ-09-D-0001 Task Order No 0010 for the U.S. Army Corps of Engineers New England District, Concord, MA.
- Woods Hole Group. 2009B. Environmental Monitoring, Sampling and Analysis Quality Assurance Project Plan Addendum. New Bedford Harbor Superfund Site, New Bedford, Massachusetts. Prepared under Contract W912WJ-09-D-0001 Task Order No 0010 for the U.S. Army Corps of Engineers New England District, Concord, MA.


APPENDIX A. NORTH OF WOOD STREET CORE PHOTOGRAPHS AND FIELD LOGS

APPENDIX B. ALPHA ANALYTICAL LABORATORIES REPORTS AND ANALYTICAL DATA

APPENDIX A: NORTH OF WOOD STREET CORE PHOTOGRAPHS AND FIELD LOGS


VOCAS S	Project Name: New Bedford Harbor Environmental Monitoring Location: New Bedford, MA Client: USACE NAE	Project #: W912WJ-09-D-0001, Task Order No. 0010 Vessel: Chief Scientist:
Da	te: 4 6 10 Station ID: 6 1 0	All Measurements are ± 0.1 feet
Logged B	By. KM Core Sample ID S-19A-	Water Depth (A):
Collection Mechanism	m: pucore CM Latitude 41°40,827'	Length of Push Core Assembly (B):
Time on Statio	on: 12:20 Longitude. 40°55.036′	Water Surface to Top of Handle (C):
Time of Collection	on: 12:25 GPS Accuracy:	Length of Core (from bottom) (D): 0.941.
Time Depart Statio	n: 12:50	Tide Elevation (from tide board) (G):
	Calculations for Determination	on of Z* Elevation
(G)	Elevation of Water Surface (NVGD) (as read from tide board):	
(H	I) Elevation of the bottom of the core (NGVD): G - (B - C)	
(z*) Eleva	tion of visual transition (NGVD(: $\mathbf{H} + (\mathbf{distance} \ \mathbf{to} \ \mathbf{visual} \ \mathbf{transition})$	
(I) Elevation of the	e sediment-water interface as measured from bottom of core (NGVD): 1	H + D
(I ₂) Elevation of	the sediment-water interface as measured from water depth (NGVD):	G-A
	(Note if $I \neq I_2$ within + 1.0 feet	t, discard and resample)

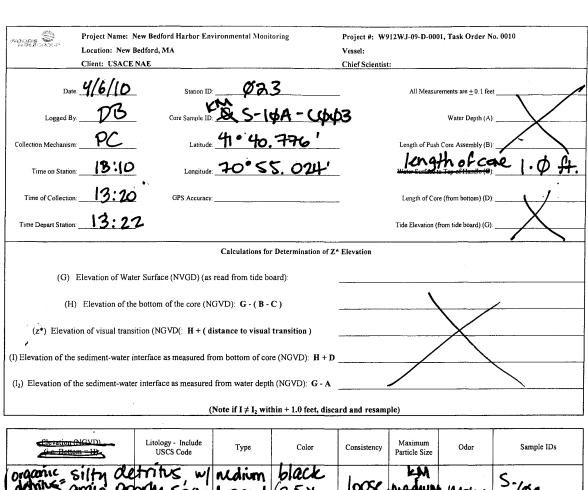





woons S	Project Name: New Bedford Harbor Environmental Monitoring	Project #: W912WJ-09-D-0001, Task Order No. 0010
94588-3406P	Location: New Bedford, MA	Vessel:
	Client: USACE NAE	Chief Scientist:
Dat	e: 4/6/10 Station ID. 6916	All Measurements are ± 0.1 feet
Logged B	y. DB Core Sample ID: S-194 - COP	Water Depth (A):
Collection Mechanism	n: 2 PC Latitude: 41040.796	Length of Push Core Assembly (B)
Time on Station	12:53 Longitude: 70°55.0	Water Surface to Top of Handle (C):
Time of Collection	CPS Accuracy	Length of Core (from bottom) (D):
Time Depart Station	13:00	Tide Elevation (from tide board) (G):
	Calculations for Determinatio	n of Z* Elevation
(G)	Elevation of Water Surface (NVGD) (as read from tide board):	
(H	i) Elevation of the bottom of the core (NGVD): G - (B - C)	
(z*) Elevat	ion of visual transition (NGVD(: H+(distance to visual transition)	
(I) Elevation of the	e sediment-water interface as measured from bottom of core (NGVD): If	I + D
(I2) Elevation of	the sediment-water interface as measured from water depth (NGVD): G	-A
	(Note if $I \neq I_2$ within + 1.0 feet	, discard and resample)

	Elevation (NOVD) (i.e. Bottom = H)	Litology - Include USCS Code	Туре	Color	Consistency	Maximum Particle Size	Odor	Sample IDs
0.0	NUMSa	ted needs	msand		loose	nedin	As Sha	S-10A-
0.3-				313) dark brown			when	C\$\$2- 0-0.5
	olayı we	ly Sand, M Sorred	L	n grasn 2-54 3/1)	firm	I con growed	hone	
0.55	clay w	1 sand	gravel 2	(2.sy	Am	2cm graves	- H ₂ S When	S-1\$A- C\$\$2- 0.5-09
09				black			split	0.3 0.1






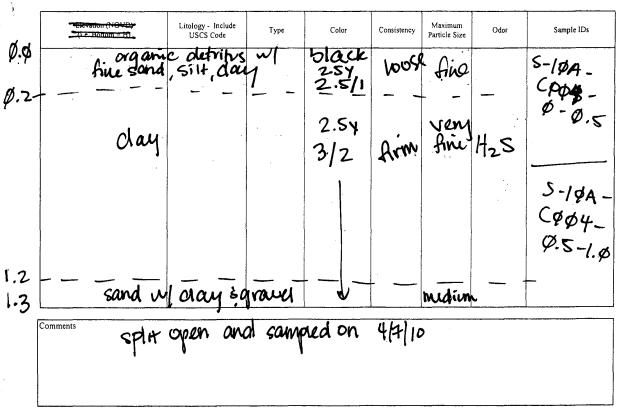



Sp1.t open and sampled on 4/7/10

\









woons	Project Name: New Bedford Harbor Environmental Monitoring	Project #: W912WJ-09-D-0001, Task Order No. 0010							
そのの影響のおりいか	Location: New Bedford, MA	Vessel:							
	Client: USACE NAE	Chief Scientist:							
Date	: 4/4/10 Station ID: \$3\$ - 6	All Measurements are ± 0.1 feet							
Logged By	: KM Core Sample ID: S-IPA-C	Water Depth (A):							
Collection Mechanism	Latitude: 41°40.75°	Length of Push Core Assembly (B):							
Time on Station	10:06 Longitude: 70°55.00	Water Surface to Top of Handle (C):							
Time of Collection	GPS Accuracy.	Length of Core (from bottom) (D):							
Time Depart Station	10:15	Tide Elevation (from tide board) (G):							
	Calculations for Determinati	ion of Z* Elevation							
(G)	Elevation of Water Surface (NVGD) (as read from tide board):								
(H)	Elevation of the bottom of the core (NGVD): G-(B-C)								
(z*) Elevati	(z*) Elevation of visual transition (NGVD(: H + (distance to visual transition)								
(I) Elevation of the sediment-water interface as measured from bottom of core (NGVD): H + D									
(I ₂) Elevation of t	(I ₂) Elevation of the sediment-water interface as measured from water depth (NGVD): G - A								
	(Note if $I \neq I_2$ within + 1.0 feet, discard and resample)								

)	Elevation (NGVD) (i.e. Bettem = H)	Litology - Include USCS Code	Туре	Color	Consistency	Maximum Particle Size	Odor	Sample IDs
Ø.D	less		advall 15 W Olipth		Rim	grand n 20m	dilla	
14								

Comments




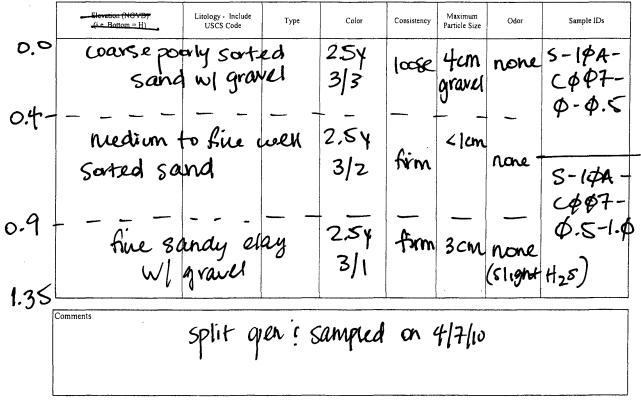
(2)	Project Name: New Bedford Harbor Environmental Monitoring	Project #: W912WJ-09-D-0001, Task Order No. 0010
22/23/23/23/23/24/25/25/25/25/25/25/25/25/25/25/25/25/25/	Location: New Bedford, MA	Vessel:
	Client: USACE NAE	Chief Scientist:
	4610 Station ID. Φ3ΦW Core Sample ID. S-1ΦA-CΦΦ 6	All Measurements are ± 0.1 feet Water Depth (A)
Collection Mechanism:	ag Latitude: 41°40, 7491	Length of Push Core Assembly (B):
Time on Station:	11:05 Longitude: 40° 55, \$\phi 35'	Water Surface to Top of Handle (C):
Time of Collection:	(1:07 GPS Accuracy.	Length of Core (from bottom) (D):
Time Depart Station:	11:15	Tide Elevation (from tide board) (G):
	Calculations for Determination of Z*	Elevation
(G) E	Elevation of Water Surface (NVGD) (as read from tide board):	
(H)	Elevation of the bottom of the core (NGVD): ${\bf G}$ - (${\bf B}$ - ${\bf C}$)	
(z*) Elevatio	on of visual transition (NGVD(: H+(distance to visual transition)	
(I) Elevation of the s	sediment-water interface as measured from bottom of core (NGVD): $\mathbf{H} + \mathbf{D}$	
(I ₂) Elevation of th	e sediment-water interface as measured from water depth (NGVD): G - A	
	(Note if $I \neq I_2$ within + 1.0 feet, disca	ard and resample)

	Elevation (NGVD) (i.e. Bottom = H)	Litology - Include USCS Code	Туре	Color	Consistency	Maximum Particle Size	Odor	Sample IDs	
0.4	fine sand organi small gradua olete increas	gravel f by less itus u	fibero \$, traough	us 2:54 312 out dark brown	hrm	1 cm graved	unique odor, sort of sweet	S-1ΦA- CΦΦ- Φ-Φ.S S-1ΦA- CΦΦ6- Φ.5-1.Φ	

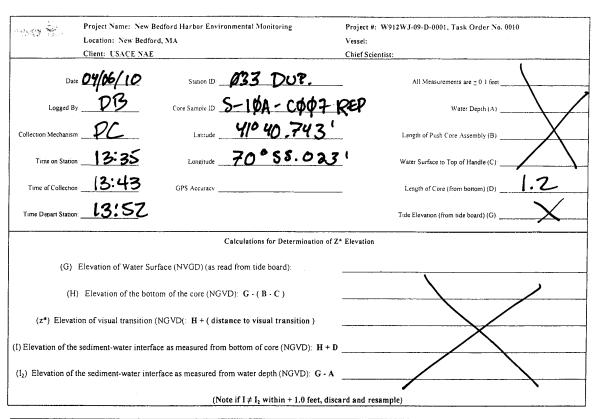
Sprit open and sampled on 47710

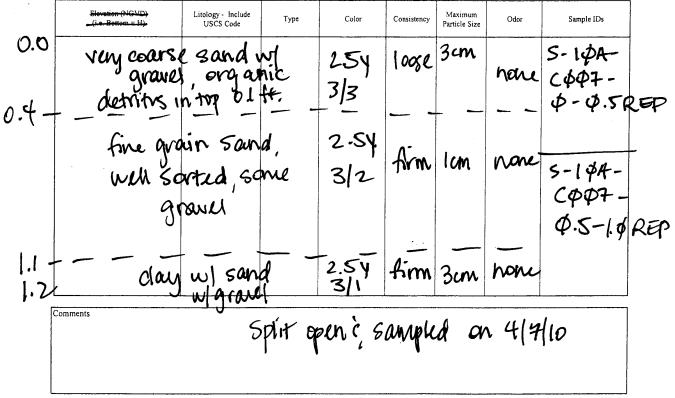














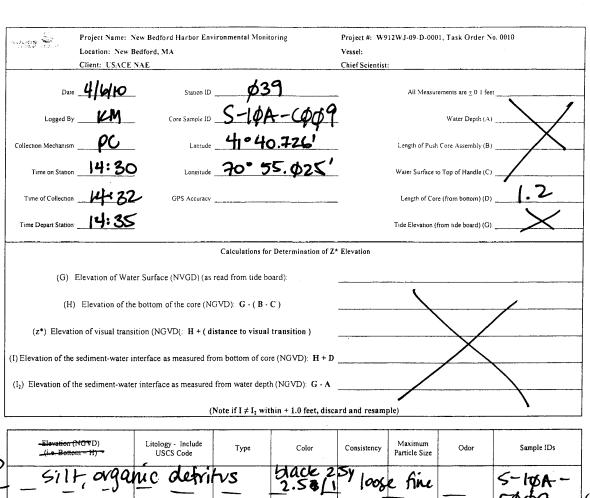





	Elevation (NOVB) (i.e. Bottom = H)	Litology - Include USCS Code	Туре	Color	Consistency	Maximum Particle Size	Odor	Sample IDs
<i>(</i>). (Silt,			black 2.5y	1008	Aine		S-1\$A-
0.1				2.5/1	_			C\$\$8-
	sandy	day u	1 lots	2.54				$\phi - \phi.5$
	of a	sher ha	sh,	3/1	£	Icm		C 164
	orga	nic detr	its	3/1	LJt M			5-19A - COO8-
		s of wa						Φ.5-
	poorly sort		coars	e				
1.3	Total	_sand	 14 .M l	rash 2.	SV -	_		
1.4	omments .	Cysta 8	hen b	usn 3	2	1		


took 3 unsuccessful coxes - lost sed. @ bottom, bent-core barrel due to hard bottom. Kept 4th core: needed use of fingers split open ? Sampled on 4/7/10








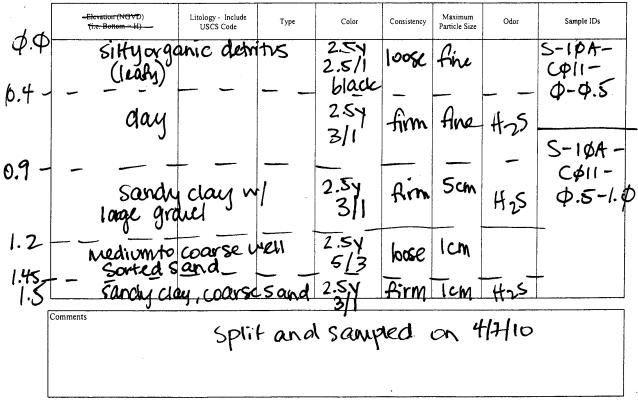





. .	<u>Elevation (NGVD)</u> (i e_Bottom = H)	Litology - Include USCS Code	Туре	Color	Consistency	Maximum Particle Size	Odor	Sample IDs	
φ.4	SiH Wl detritus Sand	organic , very fi	ne.	2.5y 2.5/1	loose	fine		S-10A- CAQ- Q-Q.S	
0.35			_						_
	Silty Sort	sand, jed fin grave	l	2.54	Am	2-3 1 cm		S-12A- COIØ- O.5-€	Ø.9
p.89	5		-						
•		cess fill g on barra				> 0.5 al, 10	A dec	rd wa	.

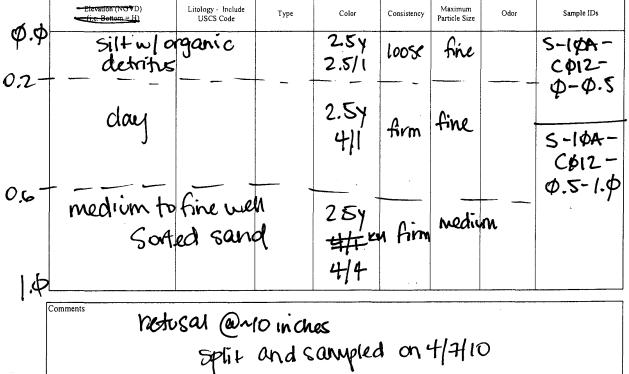





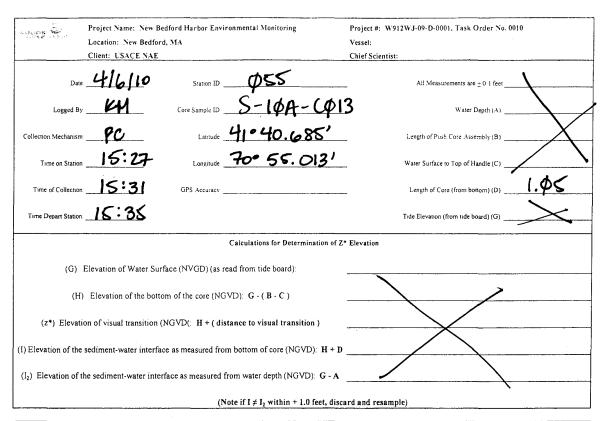


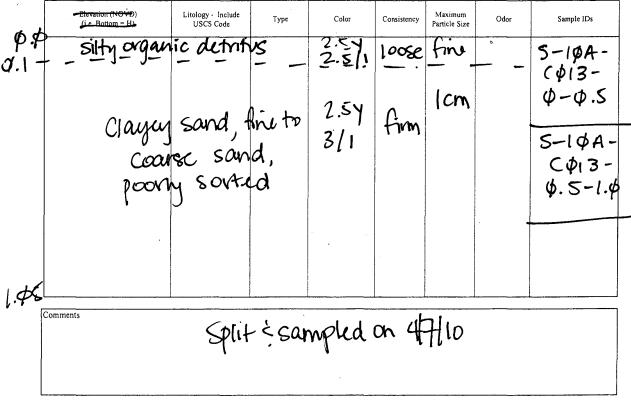














C1C1C1C1C	Project Name: New Bedford Harbor Environmental Monitoring	Project #: W912WJ-09-D-0001, Task Order No. 0010
FROM BOTTON P	Location: New Bedford, MA	Vessel:
	Client: USACE NAE	Chief Scientist:
Da	ate: 4/6/10 Station ID:	All Measurements are ± 0.1 feet
Logged I	By: KM Core Sample ID: S-IPA-C#1	Water Depth (A):
Collection Mechanis	m: PC Latitude: 41°40.669	Length of Push Core Assembly (B)
Time on Statio	on: 1540 Longitude: 10° 55. 54.	Water Surface to Top of Handle (C):
Time of Collection	on: 15:44 GPS Accuracy. 16 4.	Length of Core (from bottom) (D):
Time Depart Statio	on: 15:48	Tide Elevation (from tide board) (G):
	Calculations for Determination	n of Z* Elevation
(G)	Elevation of Water Surface (NVGD) (as read from tide board):	
(I	H) Elevation of the bottom of the core (NGVD): G - (B - C)	
		\ /
(z*) Eleva	ation of visual transition (NGVD(: H + (distance to visual transition)	
. ,	atton of visual transition (NGVD(: H + (distance to visual transition) ne sediment-water interface as measured from bottom of core (NGVD): F	I + D

Elevation (NGVD) Litology - Include USCS Code Maximum Color Consistency Sample IDs Туре Odor (i.e. Bottom = H) Particle Size φ.φ Sandy Silty clay


Stratified layers of

fine to coarse, poorly Sorted

Sand throughout, S-10A-CP14-1cm none chuck of degraded wood at 0.4 and 0.8 ft. 1.2

Comments





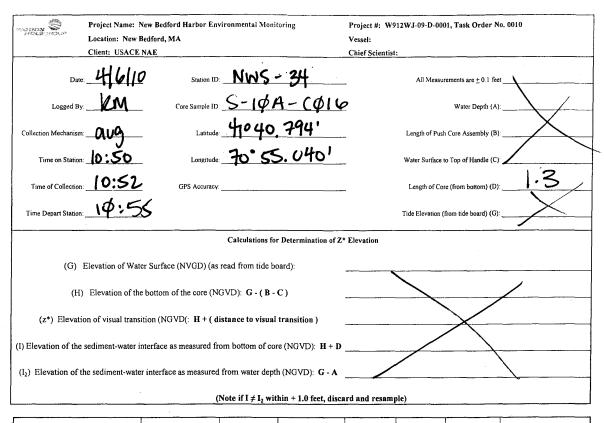
Blooming Maximum Particle Size Odor Sample IDs

Silty Sand with lots of fiberous organic detritus (roots etc) with gravel of detritus with lots of depth.

Split open and sampled on 4/410

QC Sample Corbected




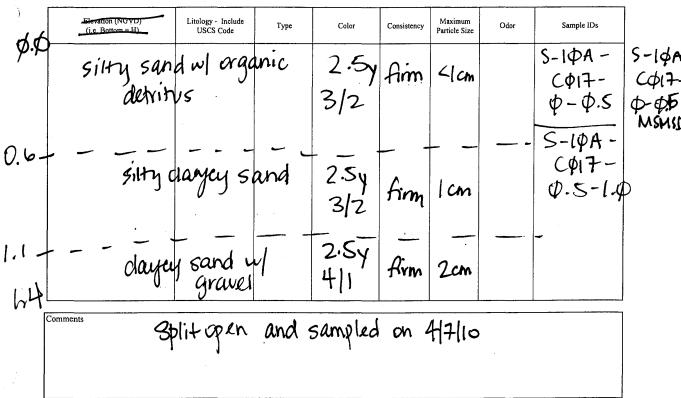


Litology - Include USCS Code Maximum Sample IDs Туре Color Odor Consistency (i.e. Bottom = H) Particle Size S-10A-Sitty Sand, organic C\$16detritus (decreasing firm 2 cm D- Ø.5 amont w/ increasing 2.54


Comments











	(i.e. Bettom - II)	Litology - Include USCS Code	Туре	Color	Consistency	Maximum Particle Size	Odor	Sample IDs
Q.Q	Siltwl 10ts o Olet	gravel a Forgan Yitus	nd ic	2.54 3/3	firm	Icm		S-1ΦA- CΦ18- Φ- Φ.5
07-	- Think to	aravel sa	nd)					S-10A- CO18- O.5-1.0
1.2	silty organi	gravel sa sand w ravel, s c detritus	Hh ohre	2.5y 412	Arm	3cm		

Comments



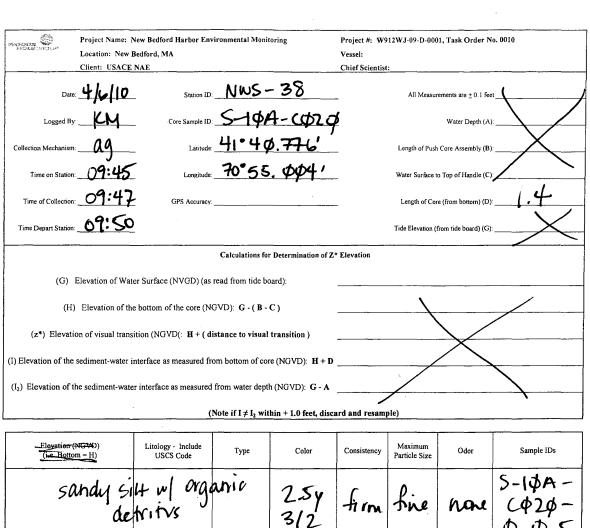
PROPERTIONS	Project Name: New Bedford Harbor Environmental Monitoring	Project #: W912WJ-09-D-0001, Task Order No. 0010
きをひれ扱うさいしいと	Location: New Bedford, MA	Vessel:
	Client: USACE NAE	Chief Scientist:
Da	ate: 04/06/10 Station ID: NUS-37	All Measurements are ± 0.1 feet
	By: DB Core Sample ID: S-IØA - CØ	\
Collection Mechanis	sm: AG Latitude 41° 40.754	Length of Push Core Assembly (B):
Time on Statio	ion: <u>08:52</u> Longitude: <u>70°54.997</u>	Water Surface to Top of Handle (C):
Time of Collection	on: ©9:08 GPS Accuracy. 12	Length of Core (from bottom) (D):
Time Depart Statio	on: 09:10	Tide Elevation (from tide board) (G):
	Calculations for Determination	of Z* Elevation
	Elevation of Water Surface (NVGD) (as read from tide board):	
(G)		
, ,	H) Elevation of the bottom of the core (NGVD): G - (B - C)	
(I	H) Elevation of the bottom of the core (NGVD): G - (B - C) ation of visual transition (NGVD(: H + (distance to visual transition))	
(z*) Eleva		x + D

) 1	Elevation (NGVD)	Litology - Include USCS Code	Туре	Color	Consistency	Maximum Particle Size	Odor	Sample IDs
9. Ф	Sand lots o det	Msilf w forganic citus	jith	2.5y 3/3	him	Icm	none	S-1ΦA- CΦ19- Φ-Φ.5
		to coarsa Sorted S						5-10a- C019- O.5-1.0
1.4								

Comments

split open and sampled on 4/7/10





Sandy Silt wil very large 2.5y

Sandy Silt wil very large 3/2

Solutions in the sample IDS

Sample IDS

Sample IDS

Sample IDS

Solutions in the sample IDS

Sample IDS

Sample IDS

Sample IDS

Solutions in the sample IDS

Sample IDS

Solutions in the sample IDS


Solutions in the sample IDS

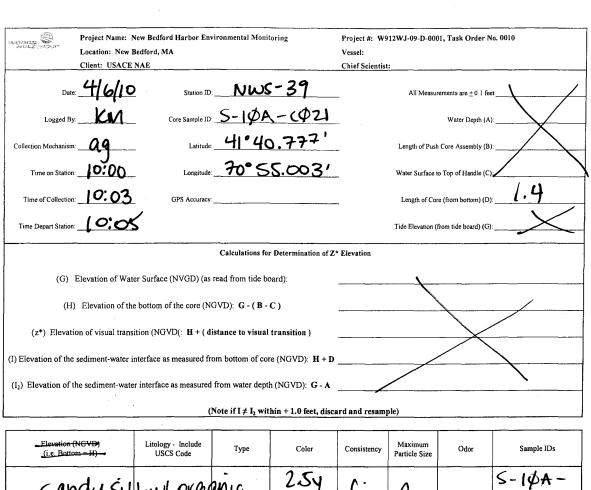
Sample IDS

Solutions in the sample

Comments

Split open and sampled on 417/10





Elevation (NGV49)
(i.e. Battom=11)

Sandy Sill w organic clerity

O.3

Sandy Sill w organic clerity

Sandy Sill w some clerity

All firm fine

S-1\$A
C\$2!
U-\$\P\$.S

Sandy Sill w some clerity

and large grower

Comments

Comments

Comments

Comments

Color Consistency Maximum Particle Size

Odor Sample IDS

Sandy Sill w organic 2.5y

Firm fine

S-1\$A
C\$2!
U.5-1.\$\P\$

Comments

Comments

Comments

Comments



APPENDIX B: ALPHA ANALYTICAL LABORATORIES REPORTS AND ANALYTICAL DATA

This page left intentionally blank



ANALYTICAL REPORT

Lab Number: L1005022

Client: Woods Hole Group

81 Technology Park Drive East Falmouth, MA 02536

ATTN: Dave Walsh
Phone: (508) 540-8080

Project Name: NEW BEDFORD HARBOR

Project Number: TO-0010 Report Date: 04/23/10

Certifications & Approvals: MA (M-MA030), NY (11627), CT (PH-0141), NH (2206), NJ (MA015), RI (LAO00299), ME (MA0030), PA (Registration #68-02089), LA NELAC (03090), FL NELAC (E87814), US Army Corps of Engineers.

320 Forbes Boulevard, Mansfield, MA 02048-1806 508-822-9300 (Fax) 508-822-3288 800-624-9220 - www.alphalab.com



Project Name: NEW BEDFORD HARBOR

Lab Number: L1005022 Project Number: TO-0010 Report Date: 04/23/10

Alpha Sample ID	Client ID	Sample Location	Collection Date/Time
L1005022-01	EB-040610-01	NEW BEDFORD, MA	04/06/10 16:15
L1005022-02	S-10A-C001-0-0.5	NEW BEDFORD, MA	04/07/10 08:50
L1005022-03	S-10A-C001-0.5-0.9	NEW BEDFORD, MA	04/07/10 08:50
L1005022-04	S-10A-C002-0-0.5	NEW BEDFORD, MA	04/07/10 09:05
L1005022-05	S-10A-C002-0.5-0.9	NEW BEDFORD, MA	04/07/10 09:05
L1005022-06	S-10A-C003-0-0.5	NEW BEDFORD, MA	04/07/10 09:20
L1005022-07	S-10A-C003-0.5-1.0	NEW BEDFORD, MA	04/07/10 09:20
L1005022-08	S-10A-C004-0-0.5	NEW BEDFORD, MA	04/07/10 09:30
L1005022-09	S-10A-C004-0.5-1.0	NEW BEDFORD, MA	04/07/10 09:30
L1005022-10	S-10A-C005-0-0.5	NEW BEDFORD, MA	04/07/10 09:45
L1005022-11	S-10A-C005-0.5-1.0	NEW BEDFORD, MA	04/07/10 09:45
L1005022-12	S-10A-C006-0-0.5	NEW BEDFORD, MA	04/07/10 10:05
L1005022-13	S-10A-C006-0.5-1.0	NEW BEDFORD, MA	04/07/10 10:05
L1005022-14	S-10A-C007-0-0.5	NEW BEDFORD, MA	04/07/10 10:25
L1005022-15	S-10A-C007-0.5-1.0	NEW BEDFORD, MA	04/07/10 10:25
L1005022-16	S-10A-C008-0-0.5	NEW BEDFORD, MA	04/07/10 10:50
L1005022-17	S-10A-C008-0.5-1.0	NEW BEDFORD, MA	04/07/10 10:50
L1005022-18	S-10A-C009-0-0.5	NEW BEDFORD, MA	04/07/10 11:10
L1005022-19	S-10A-C009-0.5-1.0	NEW BEDFORD, MA	04/07/10 11:10
L1005022-20	S-10A-C007-0-0.5REP	NEW BEDFORD, MA	04/07/10 10:40
L1005022-21	S-10A-C007-0.5-1.0REP	NEW BEDFORD, MA	04/07/10 10:40
L1005022-22	S-10A-C010-0-0.5	NEW BEDFORD, MA	04/07/10 11:25
L1005022-23	S-10A-C010-0.5-0.9	NEW BEDFORD, MA	04/07/10 11:25
L1005022-24	S-10A-C011-0-0.5	NEW BEDFORD, MA	04/07/10 11:35
L1005022-25	S-10A-C011-0.5-1.0	NEW BEDFORD, MA	04/07/10 11:35
L1005022-26	S-10A-C012-0-0.5	NEW BEDFORD, MA	04/07/10 11:50
L1005022-27	S-10A-C012-0.5-1.0	NEW BEDFORD, MA	04/07/10 11:50
L1005022-28	S-10A-C013-0-0.5	NEW BEDFORD, MA	04/07/10 12:00
L1005022-29	S-10A-C013-0.5-1.0	NEW BEDFORD, MA	04/07/10 12:00
L1005022-30	S-10A-C014-0-0.5	NEW BEDFORD, MA	04/07/10 12/15 HA
Page 2 of 131 L1005022-31	S-10A-C014-0.5-1.0	NEW BEDFORD, MA	04/07/10 12:15
NWS Monitoring W912WJ-09-D-00		B-4	Delivery Order-0010 June 2010

Alpha Sample ID	Client ID	Sample Location	Collection Date/Time
L1005022-32	S-10A-C015-0-0.5	NEW BEDFORD, MA	04/07/10 12:55
L1005022-33	S-10A-C015-0.5-1.0	NEW BEDFORD, MA	04/07/10 12:55
L1005022-34	S-10A-C016-0-0.5	NEW BEDFORD, MA	04/07/10 13:05
L1005022-35	S-10A-C016-0.5-1.0	NEW BEDFORD, MA	04/07/10 13:05
L1005022-37	S-10A-C017-0-0.5	NEW BEDFORD, MA	04/07/10 13:15
L1005022-38	S-10A-C017-0.5-1.0	NEW BEDFORD, MA	04/07/10 13:15
L1005022-40	S-10A-C018-0-0.5	NEW BEDFORD, MA	04/07/10 13:25
L1005022-41	S-10A-C018-0.5-1.0	NEW BEDFORD, MA	04/07/10 13:25
L1005022-42	S-10A-C019-0-0.5	NEW BEDFORD, MA	04/07/10 13:35
L1005022-43	S-10A-C019-0.5-1.0	NEW BEDFORD, MA	04/07/10 13:35
L1005022-44	S-10A-C020-0-0.5	NEW BEDFORD, MA	04/07/10 13:45
L1005022-45	S-10A-C020-0.5-1.0	NEW BEDFORD, MA	04/07/10 13:45
L1005022-46	S-10A-C021-0-0.5	NEW BEDFORD, MA	04/07/10 14:00
L1005022-47	S-10A-C021-0.5-1.0	NEW BEDFORD, MA	04/07/10 14:00



Project Name:NEW BEDFORD HARBORLab Number:L1005022Project Number:TO-0010Report Date:04/23/10

Case Narrative

The samples were received in accordance with the Chain of Custody and no significant deviations were encountered during the preparation or analysis unless otherwise noted. Sample Receipt, Container Information, and the Chain of Custody are located at the back of the report.

Results contained within this report relate only to the samples submitted under this Alpha Lab Number and meet all of the requirements of NELAC, for all NELAC accredited parameters. The data presented in this report is organized by parameter (i.e. VOC, SVOC, etc.). Sample specific Quality Control data (i.e. Surrogate Spike Recovery) is reported at the end of the target analyte list for each individual sample, followed by the Laboratory Batch Quality Control at the end of each parameter. If a sample was re-analyzed or re-extracted due to a required quality control corrective action and if both sets of data are reported, the Laboratory ID of the re-analysis or re-extraction is designated with an "R" or "RE", respectively. When multiple Batch Quality Control elements are reported (e.g. more than one LCS), the associated samples for each element are noted in the grey shaded header line of each data table. Any Laboratory Batch, Sample Specific % recovery or RPD value that is outside the listed Acceptance Criteria is bolded in the report. Definitions of all data qualifiers and acronyms used in this report are provided in the Glossary located at the back of the report.

Please see the associated ADEx data file for a comparison of laboratory reporting limits that were achieved with the regulatory Numerical Standards requested on the Chain of Custody.

For additional information, please contact Client Services at 800-624-9220.	

Sample Receipt

Sediment samples were received intact on April 7, 2010. Aliquots of the samples were analyzed for percent solids. Based on the results of the percent solids, samples underwent air drying and were placed in refrigerated storage until April 15, 2010 and April 16, 2010 when they were removed to extract samples for PCB Congener analysis and analyze for air-dried percent solids.

PCB Congeners by 8082

The PCB Congener analysis was performed utilizing dual column confirmation with the higher of the two values reported. Technical judgment was employed in the case of an observed interference. In each case that interference was observed on one column, the value from the opposite column was reported regardless of



Project Name:NEW BEDFORD HARBORLab Number:L1005022Project Number:TO-0010Report Date:04/23/10

Case Narrative (continued)

whether it was the higher or lower value.

The majority of samples were re-analyzed on dilution in order to quantitate the sample within the calibration range. The result should be considered estimated, and is qualified with an E flag, for any compound that exceeded the calibration on the initial analysis. The re-analysis was performed only for the compounds that exceeded the calibration range.

L1005022-42: The internal standard (IS) response on Rtx-CLPII column was elevated due to possible interference, therefore the results were reported of the compliant RTX-5 column, with the exception of compounds BZ#28, BZ#66 and BZ#153. The results for these compounds were reported off the Rtx-CLPII column due to the obvious interference observed on RTX-5. The results were flagged with an "E" qualifier due to the potentially low bias. The sample was re-analyzed at additional dilution to eliminate the interference.

The WG408427-4 and WG408427-5 MS/MSD recoveries associated with L1005022-32 were above the acceptance criteria for multiple compounds due to sample matrix interference; however, the associated LCS/LCSD recoveries were within criteria. The results of the sample utilized for the MS/MSD are considered to have a potentially high bias for these compounds.

I, the undersigned, attest under the pains and penalties of perjury that, to the best of my knowledge and belief and based upon my personal inquiry of those responsible for providing the information contained in this analytical report, such information is accurate and complete. This certificate of analysis is not complete unless this page accompanies any and all pages of this report.

B-7

Cypellia Mi Che Cynthia McQueen

Authorized Signature:

Title: Technical Director/Representative

ALPI

Date: 04/23/10

ORGANICS



PCBS



Project Name: NEW BEDFORD HARBOR Lab Number: L1005022

Project Number: TO-0010 Report Date: 04/23/10

SAMPLE RESULTS

Lab ID: L1005022-01 Client ID: EB-040610-01 Sample Location: NEW BEDFORD, MA

Matrix: Water Analytical Method: 1,8082

04/17/10 03:22 Analytical Date:

Analyst: NS Date Collected: 04/06/10 16:15 Date Received: 04/07/10 Field Prep: Extraction Method:

Not Specified EPA 3510C 04/13/10 14:40

Extraction Date: Cleanup Method1:

Cleanup Method2:

Parameter	Result	Qualifier	Units	RDL	Dilution Factor
PCB Congeners (NOAA List) - Mansfield	l Lab				
CI2-BZ#8	ND		ug/l	0.00102	1
Cl3-BZ#18	ND		ug/l	0.00102	1
Cl3-BZ#28	ND		ug/l	0.00102	1
CI4-BZ#44	ND		ug/l	0.00102	1
CI4-BZ#52	ND		ug/l	0.00102	1
Cl4-BZ#66	ND		ug/l	0.00102	1
CI5-BZ#101	ND		ug/l	0.00102	1
CI5-BZ#105	ND		ug/l	0.00102	1
CI5-BZ#118	ND		ug/l	0.00102	1
Cl6-BZ#128	ND		ug/l	0.00102	1
Cl6-BZ#138	ND		ug/l	0.00102	1
CI7-BZ#170	ND		ug/l	0.00102	1
CI7-BZ#180	ND		ug/l	0.00102	1
CI7-BZ#187	ND		ug/l	0.00102	1
CI8-BZ#195	ND		ug/l	0.00102	1
Cl9-BZ#206	ND		ug/l	0.00102	1
Cl10-BZ#209	ND		ug/l	0.00102	1

Surrogate	% Recovery	Qualifier	Acceptance Criteria	
DBOB	103		30-150	
BZ 198	85		30-150	



Project Name:NEW BEDFORD HARBORLab Number:L1005022

Project Number: TO-0010 Report Date: 04/23/10

SAMPLE RESULTS

Lab ID: L1005022-01
Client ID: EB-040610-01
Sample Location: NEW BEDFORD, MA

Matrix: Water Analytical Method: 1,8082

Analytical Date: 04/17/10 03:22

Analyst: NS

Date Collected: 04/06/10 16:15
Date Received: 04/07/10
Field Prep: Not Specified
Extraction Method: EPA 3510C
Extraction Date: 04/13/10 14:40

Cleanup Method1: ----

- - -

Cleanup Method2:

Parameter	Result	Qualifier	Units	RDL	Dilution Factor
PCB Congeners (NOAA List) - Mansfield L	_ab				
Cl6-BZ#153	ND		ug/l	0.00102	11
DBOB	103		30-150	0	
BZ 198	85		30-150)	

Project Name:NEW BEDFORD HARBORLab Number:L1005022

Project Number: TO-0010 Report Date: 04/23/10

SAMPLE RESULTS

Lab ID: L1005022-02
Client ID: S-10A-C001-0-0.5
Sample Location: NEW BEDFORD, MA

Matrix: Sediment Analytical Method: 1,8082

Analytical Date: 04/19/10 23:50

Analyst: NS Percent Solids: 100%

Date Collected:	04/07/10 08:50
Date Received:	04/07/10
Field Prep:	Not Specified
Extraction Method:	EPA 3540C
Extraction Date:	04/15/10 09:56
Cleanup Method1:	EPA 3630
Cleanup Date1:	04/16/10

Cleanup Method2: ----

Parameter	Result	Qualifier	Units	RDL	Dilution Factor
PCB Congeners (NOAA List) - Mansfield Lab					
CI2-BZ#8	18.3		ug/kg	1.32	1
Cl3-BZ#18	55.8	E	ug/kg	1.32	1
CI5-BZ#101	32.0	E	ug/kg	1.32	1
CI5-BZ#118	19.5		ug/kg	1.32	1
Cl6-BZ#128	3.78		ug/kg	1.32	1
Cl6-BZ#138	12.0		ug/kg	1.32	1
CI7-BZ#170	1.44		ug/kg	1.32	1
CI7-BZ#180	2.46		ug/kg	1.32	1
CI8-BZ#195	ND		ug/kg	1.32	1
Cl10-BZ#209	ND		ug/kg	1.32	1

Surrogate	% Recovery	Qualifier	Acceptance Criteria	
DBOB	96		30-150	
BZ 198	86		30-150	



- - - -

Project Name: NEW BEDFORD HARBOR Lab Number: L1005022

Project Number: TO-0010 Report Date: 04/23/10

SAMPLE RESULTS

Lab ID: L1005022-02
Client ID: S-10A-C001-0-0.5
Sample Location: NEW BEDFORD, MA

Matrix: Sediment Analytical Method: 1,8082

Analytical Date: 04/19/10 23:50

Analyst: NS Percent Solids: 100% Date Collected: 04/07/10 08:50
Date Received: 04/07/10
Field Prep: Not Specified
Extraction Method: EPA 3540C
Extraction Date: 04/15/10 09:56
Cleanup Method1: EPA 3630
Cleanup Date1: 04/16/10

Cleanup Method2:

Parameter	Result	Qualifier	Units	RDL	Dilution Factor
PCB Congeners (NOAA List) - Mansfield Lab					
Cl3-BZ#28	73.0	E	ug/kg	1.32	1
CI4-BZ#44	38.1	E	ug/kg	1.32	1
CI4-BZ#52	61.7	E	ug/kg	1.32	1
CI4-BZ#66	45.5	E	ug/kg	1.32	1
CI5-BZ#105	7.74		ug/kg	1.32	1
CI6-BZ#153	3.83		ug/kg	1.32	1
CI7-BZ#187	1.97		ug/kg	1.32	1
CI9-BZ#206	ND		ug/kg	1.32	1

DBOB	96	30-150
BZ 198	86	30-150



- - - -

Project Name: NEW BEDFORD HARBOR Lab Number: L1005022

Project Number: TO-0010 Report Date: 04/23/10

SAMPLE RESULTS

Lab ID: L1005022-02 D
Client ID: S-10A-C001-0-0.5
Sample Location: NEW BEDFORD, MA

Matrix: Sediment
Analytical Method: 1,8082
Analytical Date: 04/20/10 00:31

Analyst: NS Percent Solids: 100% Date Collected: 04/07/10 08:50
Date Received: 04/07/10
Field Prep: Not Specified
Extraction Method: EPA 3540C
Extraction Date: 04/15/10 09:56
Cleanup Method1: EPA 3630
Cleanup Date1: 04/16/10

Cleanup Method2:

 Parameter
 Result
 Qualifier
 Units
 RDL
 Dilution Factor

 PCB Congeners (NOAA List) - Mansfield Lab

 Cl3-BZ#18
 76.6
 ug/kg
 13.2
 10

Project Name:NEW BEDFORD HARBORLab Number:L1005022

Project Number: TO-0010 Report Date: 04/23/10

SAMPLE RESULTS

Lab ID: L1005022-02 D
Client ID: S-10A-C001-0-0.5
Sample Location: NEW BEDFORD, MA

Matrix: Sediment
Analytical Method: 1,8082
Analytical Date: 04/20/10 00:31

Analyst: NS
Percent Solids: 100%

Date Collected: 04/07/10 08:50 Date Received: 04/07/10 Field Prep: Not Specified Extraction Method: EPA 3540C **Extraction Date:** 04/15/10 09:56 Cleanup Method1: EPA 3630 Cleanup Date1: 04/16/10 Cleanup Method2: - - - -

Parameter	Result	Qualifier	Units	RDL	Dilution Factor
PCB Congeners (NOAA List) - Mansfield Lab					
Cl3-BZ#28	89.8		ug/kg	13.2	10
Cl4-BZ#44	52.5		ug/kg	13.2	10
Cl4-BZ#52	80.1		ug/kg	13.2	10
Cl4-BZ#66	58.7		ug/kg	13.2	10
CI5-BZ#101	30.9		ug/kg	13.2	10



Project Name:NEW BEDFORD HARBORLab Number:L1005022

Project Number: TO-0010 Report Date: 04/23/10

SAMPLE RESULTS

Lab ID: L1005022-04 D2
Client ID: S-10A-C002-0-0.5
Sample Location: NEW BEDFORD, MA

Matrix: Sediment Analytical Method: 1,8082

Analytical Date: 04/22/10 12:30

Date Collected:	04/07/10 09:05
Date Received:	04/07/10
Field Prep:	Not Specified
Extraction Method:	EPA 3540C
Extraction Date:	04/15/10 09:56
Cleanup Method1:	EPA 3630
Cleanup Date1:	04/16/10
Cleanup Method2:	

Parameter	Result	Qualifier	Units	RDL	Dilution Factor
PCB Congeners (NOAA List) - Mansfield Lab					
Cl3-BZ#18	233		ug/kg	33.1	25

Project Name:NEW BEDFORD HARBORLab Number:L1005022

Project Number: TO-0010 Report Date: 04/23/10

SAMPLE RESULTS

 Lab ID:
 L1005022-04
 D2

 Client ID:
 S-10A-C002-0-0.5
 Sample Location:

 NEW BEDFORD, MA
 NEW BEDFORD, MA

Matrix: Sediment Analytical Method: 1,8082

Analytical Date: 04/22/10 12:30

Date Collected:	04/07/10 09:05
Date Received:	04/07/10
Field Prep:	Not Specified
Extraction Method:	EPA 3540C
Extraction Date:	04/15/10 09:56
Cleanup Method1:	EPA 3630
Cleanup Date1:	04/16/10
Cleanup Method2:	

Parameter	Result	Qualifier	Units	RDL	Dilution Factor
PCB Congeners (NOAA List) - Mansfield Lab					
Olo D7/100	440			00.4	05
Cl3-BZ#28	448		ug/kg	33.1	25
Cl4-BZ#52	440		ug/kg	33.1	25
Cl4-BZ#66	177		ug/kg	33.1	25



Project Name:NEW BEDFORD HARBORLab Number:L1005022

Project Number: TO-0010 Report Date: 04/23/10

SAMPLE RESULTS

Lab ID: L1005022-04 D
Client ID: S-10A-C002-0-0.5
Sample Location: NEW BEDFORD, MA

Matrix: Sediment Analytical Method: 1,8082

Analytical Date: 04/20/10 01:52

Analyst: NS Percent Solids: 99% Date Collected: 04/07/10 09:05
Date Received: 04/07/10
Field Prep: Not Specified
Extraction Method: EPA 3540C
Extraction Date: 04/15/10 09:56
Cleanup Method1: EPA 3630
Cleanup Date1: 04/16/10

- - - -

Cleanup Method2:

Parameter	Result	Qualifier	Units	RDL	Dilution Factor
PCB Congeners (NOAA List) - Mansfield Lab					
Cl2-BZ#8	131		ug/kg	6.63	5
CI3-BZ#18	236	E	ug/kg	6.63	5
CI4-BZ#66	152	E	ug/kg	6.63	5
CI5-BZ#118	76.1		ug/kg	6.63	5
CI6-BZ#128	13.9		ug/kg	6.63	5
CI6-BZ#138	52.2		ug/kg	6.63	5
CI7-BZ#170	7.44		ug/kg	6.63	5
CI7-BZ#180	10.6		ug/kg	6.63	5
CI9-BZ#206	ND		ug/kg	6.63	5
Cl10-BZ#209	ND		ug/kg	6.63	5

Surrogate	% Recovery	Qualifier	Acceptance Criteria	
BZ 198	95		30-150	
DBOB	71		30-150	



Project Name:NEW BEDFORD HARBORLab Number:L1005022

Project Number: TO-0010 Report Date: 04/23/10

SAMPLE RESULTS

Lab ID: L1005022-04 D
Client ID: S-10A-C002-0-0.5
Sample Location: NEW BEDFORD, MA

Matrix: Sediment Analytical Method: 1,8082

Analytical Date: 04/20/10 01:52

Analyst: NS Percent Solids: 99%

Date Collected:	04/07/10 09:05
Date Received:	04/07/10
Field Prep:	Not Specified
Extraction Method:	EPA 3540C
Extraction Date:	04/15/10 09:56
Cleanup Method1:	EPA 3630
Cleanup Date1:	04/16/10

Cleanup Method2: ----

Parameter	Result	Qualifier	Units	RDL	Dilution Factor
PCB Congeners (NOAA List) - Mansfield Lab					
		_			_
Cl3-BZ#28	302	E	ug/kg	6.63	5
CI4-BZ#44	120		ug/kg	6.63	5
CI4-BZ#52	302	E	ug/kg	6.63	5
CI5-BZ#101	82.4		ug/kg	6.63	5
CI5-BZ#105	18.0		ug/kg	6.63	5
CI6-BZ#153	26.1		ug/kg	6.63	5
CI7-BZ#187	11.2		ug/kg	6.63	5
CI8-BZ#195	ND		ug/kg	6.63	5
CI8-BZ#195	ND		ug/kg	6.63	5

Surrogate	% Recovery	Qualifier	Acceptance Criteria	
BZ 198	95		30-150	
DBOB	71		30-150	



Project Name:NEW BEDFORD HARBORLab Number:L1005022

Project Number: TO-0010 Report Date: 04/23/10

SAMPLE RESULTS

Lab ID: L1005022-06 D2
Client ID: S-10A-C003-0-0.5
Sample Location: NEW BEDFORD, MA

Matrix: Sediment Analytical Method: 1,8082

Analytical Date: 04/21/10 11:15

Analyst: NS Percent Solids: 99% Date Collected: 04/07/10 09:20 Date Received: 04/07/10 Field Prep: Not Specified Extraction Method: EPA 3540C **Extraction Date:** 04/15/10 09:56 Cleanup Method1: EPA 3630 Cleanup Date1: 04/16/10 Cleanup Method2: - - - -

Parameter	Result	Qualifier	Units	RDL	Dilution Factor
PCB Congeners (NOAA List) - Mansfield Lab					
Cl3-BZ#28	269		ug/kg	33.4	25
CI4-BZ#52	323		ug/kg	33.4	25



Project Name: NEW BEDFORD HARBOR Lab Number: L1005022

Project Number: TO-0010 Report Date: 04/23/10

SAMPLE RESULTS

Lab ID: L1005022-06 D
Client ID: S-10A-C003-0-0.5
Sample Location: NEW BEDFORD, MA

Matrix: Sediment Analytical Method: 1,8082

Analytical Date: 04/20/10 03:14

Date Collected:	04/07/10 09:20
Date Received:	04/07/10
Field Prep:	Not Specified
Extraction Method:	EPA 3540C
Extraction Date:	04/15/10 09:56
Cleanup Method1:	EPA 3630
Cleanup Date1:	04/16/10
Cleanup Method2:	

92.1		ug/kg	13.4	10
215		ug/kg	13.4	10
180		ug/kg	13.4	10
97.2		ug/kg	13.4	10
19.1		ug/kg	13.4	10
75.5		ug/kg	13.4	10
ND		ug/kg	13.4	10
16.3		ug/kg	13.4	10
20.6		ug/kg	13.4	10
ND		ug/kg	13.4	10
ND		ug/kg	13.4	10
	92.1 215 180 97.2 19.1 75.5 ND 16.3 20.6 ND	92.1 215 180 97.2 19.1 75.5 ND 16.3 20.6 ND	92.1 ug/kg 215 ug/kg 180 ug/kg 97.2 ug/kg 19.1 ug/kg 75.5 ug/kg ND ug/kg 16.3 ug/kg 20.6 ug/kg ND ug/kg	92.1 ug/kg 13.4 215 ug/kg 13.4 180 ug/kg 13.4 97.2 ug/kg 13.4 19.1 ug/kg 13.4 75.5 ug/kg 13.4 ND ug/kg 13.4 16.3 ug/kg 13.4 20.6 ug/kg 13.4 ND ug/kg 13.4

Surrogate	% Recovery	Qualifier	Acceptance Criteria	
BZ 198	141		30-150	
DBOB	71		30-150	



Project Name:NEW BEDFORD HARBORLab Number:L1005022

Project Number: TO-0010 Report Date: 04/23/10

SAMPLE RESULTS

Lab ID: L1005022-06 D
Client ID: S-10A-C003-0-0.5
Sample Location: NEW BEDFORD, MA

Matrix: Sediment Analytical Method: 1,8082

Analytical Date: 04/20/10 03:14

Analyst: NS Percent Solids: 99%

Date Collected: 04	/07/10 09:20
Date Received: 04	/07/10
Field Prep: No	ot Specified
Extraction Method: EF	PA 3540C
Extraction Date: 04	/15/10 09:56
Cleanup Method1: EF	PA 3630
Cleanup Date1: 04	/16/10

Cleanup Method2: ----

Parameter	Result	Qualifier	Units	RDL	Dilution Factor
PCB Congeners (NOAA List) - Mansfield Lab					
Cl3-BZ#28	350	E	ug/kg	13.4	10
CI4-BZ#44	149		ug/kg	13.4	10
CI4-BZ#52	437	E	ug/kg	13.4	10
CI5-BZ#101	124		ug/kg	13.4	10
CI5-BZ#105	18.8		ug/kg	13.4	10
Cl6-BZ#153	51.6		ug/kg	13.4	10
Cl8-BZ#195	ND		ug/kg	13.4	10

Surrogate	% Recovery	Qualifier	Acceptance Criteria	
BZ 198	141		30-150	
DBOB	71		30-150	



Project Name:NEW BEDFORD HARBORLab Number:L1005022

Project Number: TO-0010 Report Date: 04/23/10

SAMPLE RESULTS

 Lab ID:
 L1005022-08
 D2

 Client ID:
 S-10A-C004-0-0.5

 Sample Location:
 NEW BEDFORD, MA

Matrix: Sediment Analytical Method: 1,8082

Analytical Date: 04/22/10 08:25

Date Collected:	04/07/10 09:30
Date Received:	04/07/10
Field Prep:	Not Specified
Extraction Method:	EPA 3540C
Extraction Date:	04/15/10 09:56
Cleanup Method1:	EPA 3630
Cleanup Date1:	04/16/10
Cleanup Method2:	

Parameter	Result	Qualifier	Units	RDL	Dilution Factor
PCB Congeners (NOAA List) - Mansfield Lab					
CI2-BZ#8	375		ug/kg	67.1	50
Cl3-BZ#18	779		ug/kg	67.1	50
CI4-BZ#66	447		ug/kg	67.1	50



Project Name:NEW BEDFORD HARBORLab Number:L1005022

Project Number: TO-0010 Report Date: 04/23/10

SAMPLE RESULTS

Lab ID: L1005022-08 D2
Client ID: S-10A-C004-0-0.5
Sample Location: NEW BEDFORD, MA

Matrix: Sediment Analytical Method: 1,8082

Analytical Date: 04/22/10 08:25

Date Collected:	04/07/10 09:30
Date Received:	04/07/10
Field Prep:	Not Specified
Extraction Method:	EPA 3540C
Extraction Date:	04/15/10 09:56
Cleanup Method1:	EPA 3630
Cleanup Date1:	04/16/10
Cleanup Method2:	

Parameter	Result	Qualifier	Units	RDL	Dilution Factor
PCB Congeners (NOAA List) - Mansfield Lab					
CI3-BZ#28	1160		ug/kg	67.1	50
CI4-BZ#44	396		ug/kg	67.1	50
CI4-BZ#52	863		ug/kg	67.1	50



Project Name: NEW BEDFORD HARBOR Lab Number: L1005022

Project Number: TO-0010 Report Date: 04/23/10

SAMPLE RESULTS

Lab ID: L1005022-08 D
Client ID: S-10A-C004-0-0.5
Sample Location: NEW BEDFORD, MA

Matrix: Sediment Analytical Method: 1,8082

Analytical Date: 04/20/10 05:58

Date Collected:	04/07/10 09:30
Date Received:	04/07/10
Field Prep:	Not Specified
Extraction Method:	EPA 3540C
Extraction Date:	04/15/10 09:56
Cleanup Method1:	EPA 3630
Cleanup Date1:	04/16/10
Cleanup Method2:	

Parameter	Result	Qualifier	Units	RDL	Dilution Factor
PCB Congeners (NOAA List) - Mansfield Lab					
Cl2-BZ#8	274	Е	ug/kg	6.71	5
Cl3-BZ#18	484	E	ug/kg	6.71	5
Cl4-BZ#66	285	E	ug/kg	6.71	5
CI5-BZ#118	116		ug/kg	6.71	5
Cl6-BZ#128	18.4		ug/kg	6.71	5
CI7-BZ#170	9.79		ug/kg	6.71	5
CI7-BZ#180	12.6		ug/kg	6.71	5
CI7-BZ#187	15.3		ug/kg	6.71	5
CI8-BZ#195	ND		ug/kg	6.71	5
Cl9-BZ#206	ND		ug/kg	6.71	5
Cl10-BZ#209	ND		ug/kg	6.71	5

Surrogate	% Recovery	Qualifier	Acceptance Criteria	
BZ 198	62		30-150	
DBOB	36		30-150	



Project Name:NEW BEDFORD HARBORLab Number:L1005022

Project Number: TO-0010 Report Date: 04/23/10

SAMPLE RESULTS

Lab ID: L1005022-08 D
Client ID: S-10A-C004-0-0.5
Sample Location: NEW BEDFORD, MA

Matrix: Sediment Analytical Method: 1,8082

Analytical Date: 04/20/10 05:58

Date Collected:	04/07/10 09:30
Date Received:	04/07/10
Field Prep:	Not Specified
Extraction Method:	EPA 3540C
Extraction Date:	04/15/10 09:56
Cleanup Method1:	EPA 3630
Cleanup Date1:	04/16/10
Cleanup Method2:	

Parameter	Result	Qualifier	Units	RDL	Dilution Factor
PCB Congeners (NOAA List) - Mansfield Lab					
Cl3-BZ#28	663	E	ug/kg	6.71	5
CI4-BZ#44	219	E	ug/kg	6.71	5
Cl4-BZ#52	474	E	ug/kg	6.71	5
CI5-BZ#101	133		ug/kg	6.71	5
CI5-BZ#105	24.7		ug/kg	6.71	5
Cl6-BZ#138	34.9		ug/kg	6.71	5
Cl6-BZ#153	47.8		ug/kg	6.71	5

Surrogate	% Recovery	Qualifier	Acceptance Criteria	
BZ 198	62		30-150	
DBOB	36		30-150	



Project Name:NEW BEDFORD HARBORLab Number:L1005022

Project Number: TO-0010 Report Date: 04/23/10

SAMPLE RESULTS

Lab ID: L1005022-10 D2
Client ID: S-10A-C005-0-0.5
Sample Location: NEW BEDFORD, MA

Matrix: Sediment Analytical Method: 1,8082

Analytical Date: 04/21/10 12:37

Analyst: NS Percent Solids: 99% Date Collected: 04/07/10 09:45 Date Received: 04/07/10 Field Prep: Not Specified Extraction Method: EPA 3540C **Extraction Date:** 04/15/10 09:56 Cleanup Method1: EPA 3630 Cleanup Date1: 04/16/10 Cleanup Method2: - - - -

Parameter	Result	Qualifier	Units	RDL	Dilution Factor
PCB Congeners (NOAA List) - Mansfield Lab					
Cl4-BZ#52	180		ug/kg	13.3	10
Cl4-BZ#66	163		ug/kg	13.3	10
CI5-BZ#118	144		ug/kg	13.3	10

Project Name:NEW BEDFORD HARBORLab Number:L1005022

Project Number: TO-0010 Report Date: 04/23/10

SAMPLE RESULTS

 Lab ID:
 L1005022-10
 D2

 Client ID:
 S-10A-C005-0-0.5
 Sample Location:

 NEW BEDFORD, MA

Matrix: Sediment Analytical Method: 1,8082

Analytical Date: 04/21/10 12:37

Analyst: NS Percent Solids: 99% Date Collected: 04/07/10 09:45 Date Received: 04/07/10 Field Prep: Not Specified Extraction Method: EPA 3540C **Extraction Date:** 04/15/10 09:56 Cleanup Method1: EPA 3630 Cleanup Date1: 04/16/10 Cleanup Method2: - - - -

Parameter	Result	Qualifier	Units	RDL	Dilution Factor
PCB Congeners (NOAA List) - Mansfield Lab					
CI3-BZ#28	137		ug/kg	13.3	10



- - - -

Project Name: NEW BEDFORD HARBOR Lab Number: L1005022

Project Number: TO-0010 Report Date: 04/23/10

SAMPLE RESULTS

Lab ID: L1005022-10 D
Client ID: S-10A-C005-0-0.5
Sample Location: NEW BEDFORD, MA

Matrix: Sediment Analytical Method: 1,8082

Analytical Date: 04/20/10 07:20

Analyst: NS Percent Solids: 99% Date Collected: 04/07/10 09:45
Date Received: 04/07/10
Field Prep: Not Specified
Extraction Method: EPA 3540C
Extraction Date: 04/15/10 09:56
Cleanup Method1: EPA 3630
Cleanup Date1: 04/16/10

Cleanup Method2:

Parameter	Result	Qualifier	Units	RDL	Dilution Factor
PCB Congeners (NOAA List) - Mansfield	d Lab				
CI2-BZ#8	15.0		ug/kg	6.65	5
CI3-BZ#18	35.7		ug/kg	6.65	5
CI4-BZ#44	82.7		ug/kg	6.65	5
CI4-BZ#52	190	E	ug/kg	6.65	5
CI4-BZ#66	174	E	ug/kg	6.65	5
CI5-BZ#118	140	Е	ug/kg	6.65	5
CI6-BZ#128	31.7		ug/kg	6.65	5
CI6-BZ#138	112		ug/kg	6.65	5
CI7-BZ#170	15.5		ug/kg	6.65	5
CI7-BZ#180	21.2		ug/kg	6.65	5
CI7-BZ#187	18.4		ug/kg	6.65	5
CI8-BZ#195	ND		ug/kg	6.65	5
CI9-BZ#206	ND		ug/kg	6.65	5
Cl10-BZ#209	ND		ug/kg	6.65	5

Surrogate	% Recovery	Qualifier	Acceptance Criteria	
DBOB	96		30-150	
BZ 198	106		30-150	



Project Name:NEW BEDFORD HARBORLab Number:L1005022

Project Number: TO-0010 Report Date: 04/23/10

SAMPLE RESULTS

Lab ID: L1005022-10 D
Client ID: S-10A-C005-0-0.5
Sample Location: NEW BEDFORD, MA

Matrix: Sediment Analytical Method: 1,8082

Analytical Date: 04/20/10 07:20

Analyst: NS Percent Solids: 99% Date Collected: 04/07/10 09:45
Date Received: 04/07/10
Field Prep: Not Specified
Extraction Method: EPA 3540C
Extraction Date: 04/15/10 09:56
Cleanup Method1: EPA 3630
Cleanup Date1: 04/16/10

Cleanup Method2:

Parameter	Result	Qualifier	Units	RDL	Dilution Factor
PCB Congeners (NOAA List) - Mansfield Lab					
Cl3-BZ#28	144	Е	ug/kg	6.65	5
CI5-BZ#101	118		ug/kg	6.65	5
CI5-BZ#105	35.1		ug/kg	6.65	5
CI6-BZ#153	38.6		ug/kg	6.65	5

DBOB 96 30-150 BZ 198 106 30-150



Project Name:NEW BEDFORD HARBORLab Number:L1005022

Project Number: TO-0010 Report Date: 04/23/10

SAMPLE RESULTS

Lab ID: L1005022-12 D2
Client ID: S-10A-C006-0-0.5
Sample Location: NEW BEDFORD, MA

Matrix: Sediment Analytical Method: 1,8082

Analytical Date: 04/21/10 13:18

Date Collected:	04/07/10 10:05
Date Received:	04/07/10
Field Prep:	Not Specified
Extraction Method:	EPA 3540C
Extraction Date:	04/15/10 09:56
Cleanup Method1:	EPA 3630
Cleanup Date1:	04/16/10
Cleanup Method2:	

Parameter	Result	Qualifier	Units	RDL	Dilution Factor
PCB Congeners (NOAA List) - Mansfield Lab					
Cl4-BZ#52	172		ug/kg	13.2	10
CI4-BZ#66	236		ug/kg	13.2	10
CI5-BZ#118	214		ug/kg	13.2	10



Project Name:NEW BEDFORD HARBORLab Number:L1005022

Project Number: TO-0010 Report Date: 04/23/10

SAMPLE RESULTS

Lab ID: L1005022-12 D2
Client ID: S-10A-C006-0-0.5
Sample Location: NEW BEDFORD, MA

Matrix: Sediment Analytical Method: 1,8082

Analytical Date: 04/21/10 13:18

Analyst: NS Percent Solids: 100% Date Collected: 04/07/10 10:05 Date Received: 04/07/10 Field Prep: Not Specified Extraction Method: EPA 3540C **Extraction Date:** 04/15/10 09:56 Cleanup Method1: EPA 3630 Cleanup Date1: 04/16/10 Cleanup Method2: - - - -

Parameter	Result	Qualifier	Units	RDL	Dilution Factor
PCB Congeners (NOAA List) - Mansfield Lab					
Cl5-BZ#101	175		ug/kg	13.2	10



Project Name: NEW BEDFORD HARBOR Lab Number: L1005022

Project Number: TO-0010 Report Date: 04/23/10

SAMPLE RESULTS

Lab ID: L1005022-12 D
Client ID: S-10A-C006-0-0.5
Sample Location: NEW BEDFORD, MA

Matrix: Sediment Analytical Method: 1,8082

Analytical Date: 04/20/10 08:42

Date Collected:	04/07/10 10:05
Date Received:	04/07/10
Field Prep:	Not Specified
Extraction Meth	od: EPA 3540C
Extraction Date:	04/15/10 09:56
Cleanup Method	d1: EPA 3630
Cleanup Date1:	04/16/10
Cleanup Method	d2:

17.2		ug/kg	6.62	5
60.9		ug/kg	6.62	5
82.4		ug/kg	6.62	5
161	E	ug/kg	6.62	5
231	E	ug/kg	6.62	5
201	E	ug/kg	6.62	5
25.0		ug/kg	6.62	5
22.8		ug/kg	6.62	5
ND		ug/kg	6.62	5
ND		ug/kg	6.62	5
ND		ug/kg	6.62	5
	60.9 82.4 161 231 201 25.0 22.8 ND	60.9 82.4 161 E 231 E 201 E 25.0 22.8 ND	60.9 ug/kg 82.4 ug/kg 161 E ug/kg 231 E ug/kg 201 E ug/kg 25.0 ug/kg ND ug/kg ND ug/kg	60.9

Surrogate	% Recovery	Qualifier	Acceptance Criteria	
DBOB	98		30-150	
BZ 198	103		30-150	



Project Name:NEW BEDFORD HARBORLab Number:L1005022

Project Number: TO-0010 Report Date: 04/23/10

SAMPLE RESULTS

Lab ID: L1005022-12 D
Client ID: S-10A-C006-0-0.5
Sample Location: NEW BEDFORD, MA

Matrix: Sediment Analytical Method: 1,8082

Analytical Date: 04/20/10 08:42

Date Collected:	04/07/10 10:05
Date Received:	04/07/10
Field Prep:	Not Specified
Extraction Method:	EPA 3540C
Extraction Date:	04/15/10 09:56
Cleanup Method1:	EPA 3630
Cleanup Date1:	04/16/10
Cleanup Method2:	

Parameter	Result	Qualifier	Units	RDL	Dilution Factor
PCB Congeners (NOAA List) - Mansfield Lab					
Cl3-BZ#28	129		ug/kg	6.62	5
CI5-BZ#101	157	E	ug/kg	6.62	5
CI5-BZ#105	18.5		ug/kg	6.62	5
CI6-BZ#128	8.01		ug/kg	6.62	5
Cl6-BZ#138	45.0		ug/kg	6.62	5
Cl6-BZ#153	53.7		ug/kg	6.62	5
CI7-BZ#170	9.38		ug/kg	6.62	5

DBOB	98	30-150
BZ 198	103	30-150



Project Name:NEW BEDFORD HARBORLab Number:L1005022

Project Number: TO-0010 Report Date: 04/23/10

SAMPLE RESULTS

Lab ID: L1005022-14
Client ID: S-10A-C007-0-0.5
Sample Location: NEW BEDFORD, MA

Matrix: Sediment Analytical Method: 1,8082

Analytical Date: 04/19/10 23:09

Date Collected:	04/07/10 10:25
Date Received:	04/07/10
Field Prep:	Not Specified
Extraction Method:	EPA 3540C
Extraction Date:	04/15/10 09:56
Cleanup Method1:	EPA 3630
Cleanup Date1:	04/16/10
Cleanup Method2:	

Parameter	Result	Qualifier	Units	RDL	Dilution Factor
PCB Congeners (NOAA List) - Mansfield Lab					
CI4-BZ#66	8.59		ug/kg	1.32	1
CI5-BZ#101	8.06		ug/kg	1.32	1
CI5-BZ#118	4.72		ug/kg	1.32	1
CI6-BZ#128	ND		ug/kg	1.32	1
CI6-BZ#138	3.65		ug/kg	1.32	1
CI7-BZ#180	ND		ug/kg	1.32	1
CI7-BZ#187	ND		ug/kg	1.32	1
Cl10-BZ#209	ND		ug/kg	1.32	1

Surrogate	% Recovery	Qualifier	Acceptance Criteria	
BZ 198	85		30-150	
DBOB	68		30-150	



Project Name:NEW BEDFORD HARBORLab Number:L1005022

Project Number: TO-0010 Report Date: 04/23/10

SAMPLE RESULTS

Lab ID: L1005022-14
Client ID: S-10A-C007-0-0.5
Sample Location: NEW BEDFORD, MA

Matrix: Sediment Analytical Method: 1,8082

Analytical Date: 04/19/10 23:09

Date Collected:	04/07/10 10:25
Date Received:	04/07/10
Field Prep:	Not Specified
Extraction Method:	EPA 3540C
Extraction Date:	04/15/10 09:56
Cleanup Method1:	EPA 3630
Cleanup Date1:	04/16/10
Cleanup Method2:	

PCB Congeners (NOAA List) - Mansfield Lab Cl2-BZ#8 4.74 ug/kg 1.32 Cl3-BZ#18 12.0 ug/kg 1.32 Cl3-BZ#28 17.5 ug/kg 1.32 Cl4-BZ#44 6.65 ug/kg 1.32 Cl4-BZ#52 20.9 ug/kg 1.32 Cl5-BZ#105 ND ug/kg 1.32 Cl6-BZ#153 2.09 ug/kg 1.32 Cl7-BZ#170 ND ug/kg 1.32		Result	Qualifier	Units	RDL	Dilution Factor
Cl3-BZ#18 12.0 ug/kg 1.32 Cl3-BZ#28 17.5 ug/kg 1.32 Cl4-BZ#44 6.65 ug/kg 1.32 Cl4-BZ#52 20.9 ug/kg 1.32 Cl5-BZ#105 ND ug/kg 1.32 Cl6-BZ#153 2.09 ug/kg 1.32	geners (NOAA List) - Mansfield Lab					
Cl3-BZ#18 12.0 ug/kg 1.32 Cl3-BZ#28 17.5 ug/kg 1.32 Cl4-BZ#44 6.65 ug/kg 1.32 Cl4-BZ#52 20.9 ug/kg 1.32 Cl5-BZ#105 ND ug/kg 1.32 Cl6-BZ#153 2.09 ug/kg 1.32					4.00	_
Cl3-BZ#28 17.5 ug/kg 1.32 Cl4-BZ#44 6.65 ug/kg 1.32 Cl4-BZ#52 20.9 ug/kg 1.32 Cl5-BZ#105 ND ug/kg 1.32 Cl6-BZ#153 2.09 ug/kg 1.32		4.74		ug/kg	1.32	1
Cl4-BZ#44 6.65 ug/kg 1.32 Cl4-BZ#52 20.9 ug/kg 1.32 Cl5-BZ#105 ND ug/kg 1.32 Cl6-BZ#153 2.09 ug/kg 1.32		12.0		ug/kg	1.32	1
Cl4-BZ#52 20.9 ug/kg 1.32 Cl5-BZ#105 ND ug/kg 1.32 Cl6-BZ#153 2.09 ug/kg 1.32		17.5		ug/kg	1.32	1
CI5-BZ#105 ND ug/kg 1.32 CI6-BZ#153 2.09 ug/kg 1.32		6.65		ug/kg	1.32	1
Cl6-BZ#153 2.09 ug/kg 1.32		20.9		ug/kg	1.32	1
		ND		ug/kg	1.32	1
CI7-BZ#170 ND ug/kg 1.32		2.09		ug/kg	1.32	1
		ND		ug/kg	1.32	1
Cl8-BZ#195 ND ug/kg 1.32		ND		ug/kg	1.32	1
Cl9-BZ#206 ND ug/kg 1.32		ND		ug/kg	1.32	1

Surrogate	% Recovery	Qualifier	Acceptance Criteria	
BZ 198	85		30-150	
DBOB	68		30-150	



04/07/10 10:50

Not Specified

04/15/10 09:56

EPA 3540C

EPA 3630

25

25

04/07/10

Project Name:NEW BEDFORD HARBORLab Number:L1005022

Project Number: TO-0010 Report Date: 04/23/10

Result

452

187

516

209

Qualifier

ug/kg

ug/kg

SAMPLE RESULTS

Lab ID: L1005022-16 D2
Client ID: S-10A-C008-0-0.5
Sample Location: NEW BEDFORD, MA

Matrix: Sediment Analytical Method: 1,8082

Analytical Date: 04/21/10 13:59

PCB Congeners (NOAA List) - Mansfield Lab

Analyst: NS Percent Solids: 99%

Parameter

CI3-BZ#28

CI4-BZ#44

CI4-BZ#52

CI4-BZ#66

	anup Date1: anup Method2:	04/16/10
Units	RDL	Dilution Factor
ug/kg	33.4	25
ug/kg	33.4	25

33.4

33.4

Date Collected:

Date Received:

Extraction Method:

Cleanup Method1:

Extraction Date:

Field Prep:



Project Name:NEW BEDFORD HARBORLab Number:L1005022

Project Number: TO-0010 Report Date: 04/23/10

SAMPLE RESULTS

Lab ID: L1005022-16 D
Client ID: S-10A-C008-0-0.5
Sample Location: NEW BEDFORD, MA

Matrix: Sediment Analytical Method: 1,8082

Analytical Date: 04/20/10 10:03

Analyst: NS Percent Solids: 99%

Date Collected:	04/07/10 10:50
Date Received:	04/07/10
Field Prep:	Not Specified
Extraction Method:	EPA 3540C
Extraction Date:	04/15/10 09:56
Cleanup Method1:	EPA 3630
Cleanup Date1:	04/16/10

Cleanup Method2: ----

Parameter	Result	Qualifier	Units	RDL	Dilution Factor			
PCB Congeners (NOAA List) - Mansfield Lab								
CI2-BZ#8	170		ug/kg	13.4	10			
Cl3-BZ#18	216		ug/kg	13.4	10			
CI5-BZ#118	215		ug/kg	13.4	10			
CI7-BZ#170	23.6		ug/kg	13.4	10			
CI7-BZ#180	31.4		ug/kg	13.4	10			
CI7-BZ#187	40.0		ug/kg	13.4	10			
Cl9-BZ#206	ND		ug/kg	13.4	10			
CI10-BZ#209	ND		ug/kg	13.4	10			

Surrogate	% Recovery	Qualifier	Acceptance Criteria	
BZ 198	140		30-150	
DBOB	82		30-150	



Project Name: NEW BEDFORD HARBOR Lab Number: L1005022

Project Number: TO-0010 Report Date: 04/23/10

SAMPLE RESULTS

Lab ID: L1005022-16 D
Client ID: S-10A-C008-0-0.5
Sample Location: NEW BEDFORD, MA

Matrix: Sediment Analytical Method: 1,8082

Analytical Date: 04/20/10 10:03

04/07/10 10:50
04/07/10
Not Specified
EPA 3540C
04/15/10 09:56
EPA 3630
04/16/10

Parameter	Result	Qualifier	Units	RDL	Dilution Factor
PCB Congeners (NOAA List) - Mansfield Lab					
Cl3-BZ#28	706	E	ug/kg	13.4	10
CI4-BZ#44	278	E	ug/kg	13.4	10
Cl4-BZ#52	774	E	ug/kg	13.4	10
Cl4-BZ#66	306	E	ug/kg	13.4	10
CI5-BZ#101	255		ug/kg	13.4	10
Cl5-BZ#105	37.2		ug/kg	13.4	10
Cl6-BZ#128	17.8		ug/kg	13.4	10
Cl6-BZ#138	73.2		ug/kg	13.4	10
Cl6-BZ#153	111		ug/kg	13.4	10
Cl8-BZ#195	ND		ug/kg	13.4	10

Surrogate	% Recovery	Qualifier	Acceptance Criteria	
BZ 198	140		30-150	
DBOB	82		30-150	



Project Name:NEW BEDFORD HARBORLab Number:L1005022

Project Number: TO-0010 Report Date: 04/23/10

SAMPLE RESULTS

Lab ID: L1005022-18 D2
Client ID: S-10A-C009-0-0.5
Sample Location: NEW BEDFORD, MA

Matrix: Sediment Analytical Method: 1,8082

Analytical Date: 04/22/10 09:06

Date Collected:	04/07/10 11:10
Date Received:	04/07/10
Field Prep:	Not Specified
Extraction Method:	EPA 3540C
Extraction Date:	04/15/10 09:56
Cleanup Method1:	EPA 3630
Cleanup Date1:	04/16/10
Cleanup Method2:	

Parameter	Result	Qualifier	Units	RDL	Dilution Factor
PCB Congeners (NOAA List) - Mansfield Lab					
CI2-BZ#8	172		ug/kg	65.8	50
Cl3-BZ#18	366		ug/kg	65.8	50



Project Name:NEW BEDFORD HARBORLab Number:L1005022

Project Number: TO-0010 Report Date: 04/23/10

SAMPLE RESULTS

Lab ID: L1005022-18 D2
Client ID: S-10A-C009-0-0.5
Sample Location: NEW BEDFORD, MA

Matrix: Sediment Analytical Method: 1,8082

Analytical Date: 04/22/10 09:06

Date Collected:	04/07/10 11:10
Date Received:	04/07/10
Field Prep:	Not Specified
Extraction Method:	EPA 3540C
Extraction Date:	04/15/10 09:56
Cleanup Method1:	EPA 3630
Cleanup Date1:	04/16/10
Cleanup Method2:	

Parameter	Result	Qualifier	Units	RDL	Dilution Factor
PCB Congeners (NOAA List) - Mansfield Lab					
Cl3-BZ#28	529		ug/kg	65.8	50
Cl4-BZ#44	256		ug/kg	65.8	50
Cl4-BZ#52	1180		ug/kg	65.8	50
Cl4-BZ#66	261		ug/kg	65.8	50



Project Name:NEW BEDFORD HARBORLab Number:L1005022

Project Number: TO-0010 Report Date: 04/23/10

SAMPLE RESULTS

Lab ID: L1005022-18 D
Client ID: S-10A-C009-0-0.5
Sample Location: NEW BEDFORD, MA

Matrix: Sediment Analytical Method: 1,8082

Analytical Date: 04/20/10 11:25

Date Collected:	04/07/10 11:10
Date Received:	04/07/10
Field Prep:	Not Specified
Extraction Method:	EPA 3540C
Extraction Date:	04/15/10 09:56
Cleanup Method1:	EPA 3630
Cleanup Date1:	04/16/10
Cleanup Method2:	

Parameter	Result	Qualifier	Units	RDL Dilution Fac	
PCB Congeners (NOAA List) - Mansfield Lab					
Cl2-BZ#8	294	E	ug/kg	13.2	10
Cl3-BZ#18	692	E	ug/kg	13.2	10
CI5-BZ#118	119		ug/kg	13.2	10
CI6-BZ#128	21.3		ug/kg	13.2	10
CI7-BZ#170	13.7		ug/kg	13.2	10
CI7-BZ#180	19.3		ug/kg	13.2	10
CI7-BZ#187	42.5		ug/kg	13.2	10
Cl9-BZ#206	ND		ug/kg	13.2	10
Cl10-BZ#209	ND		ug/kg	13.2	10

DBOB	87	30-150
BZ 198	100	30-150



Project Name:NEW BEDFORD HARBORLab Number:L1005022

Project Number: TO-0010 Report Date: 04/23/10

SAMPLE RESULTS

Lab ID: L1005022-18 D
Client ID: S-10A-C009-0-0.5
Sample Location: NEW BEDFORD, MA

Matrix: Sediment Analytical Method: 1,8082

Analytical Date: 04/20/10 11:25

Date Collected:	04/07/10 11:10
Date Received:	04/07/10
Field Prep:	Not Specified
Extraction Method:	EPA 3540C
Extraction Date:	04/15/10 09:56
Cleanup Method1:	EPA 3630
Cleanup Date1:	04/16/10
Cleanup Method2:	

Parameter	Result	Qualifier	Units	RDL	Dilution Factor		
PCB Congeners (NOAA List) - Mansfield Lab							
Cl3-BZ#28	664	E	ug/kg	13.2	10		
CI4-BZ#44	330	E	ug/kg	13.2	10		
CI4-BZ#52	1540	E	ug/kg	13.2	10		
CI4-BZ#66	360	E	ug/kg	13.2	10		
CI5-BZ#101	188	<u> </u>	ug/kg	13.2	10		
CI5-BZ#105	20.3		ug/kg	13.2	10		
CI6-BZ#138	40.5		ug/kg	13.2	10		
CI6-BZ#153	103		ug/kg	13.2	10		
CI8-BZ#195	ND		ug/kg	13.2	10		
010 DE# 130	110		ug/Ng	10.2	10		

Surrogate	% Recovery	Qualifier	Acceptance Criteria	
DBOB	87		30-150	
BZ 198	100		30-150	

Project Name:NEW BEDFORD HARBORLab Number:L1005022

Project Number: TO-0010 Report Date: 04/23/10

SAMPLE RESULTS

Lab ID: L1005022-20 D2
Client ID: S-10A-C007-0-0.5REP
Sample Location: NEW BEDFORD, MA

Matrix: Sediment
Analytical Method: 1,8082
Analytical Date: 04/21/10 15:21

Analyst: NS Percent Solids: 100% Date Collected: 04/07/10 10:40 Date Received: 04/07/10 Field Prep: Not Specified Extraction Method: EPA 3540C **Extraction Date:** 04/15/10 09:56 Cleanup Method1: EPA 3630 Cleanup Date1: 04/16/10 Cleanup Method2: - - - -

Parameter	Result	Qualifier	Units	RDL	Dilution Factor	
PCB Congeners (NOAA List) - Mansfield Lab						
Cl3-BZ#28	182		ug/kg	33.0	25	
CI4-BZ#52	212		ug/kg	33.0	25	

Project Name:NEW BEDFORD HARBORLab Number:L1005022

Project Number: TO-0010 Report Date: 04/23/10

SAMPLE RESULTS

Lab ID: L1005022-20 D
Client ID: S-10A-C007-0-0.5REP
Sample Location: NEW BEDFORD, MA

Matrix: Sediment Analytical Method: 1,8082

Analytical Date: 04/20/10 14:09

Date Collected:	04/07/10 10:40
Date Received:	04/07/10
Field Prep:	Not Specified
Extraction Method:	EPA 3540C
Extraction Date:	04/15/10 09:56
Cleanup Method1:	EPA 3630
Cleanup Date1:	04/16/10
Cleanup Method2:	

Parameter	Result	Qualifier	Units	RDL	Dilution Factor
PCB Congeners (NOAA List) - Mansfield Lab					
Cl3-BZ#18	170		ug/kg	13.2	10
CI5-BZ#118	72.9		ug/kg	13.2	10
CI6-BZ#128	14.9		ug/kg	13.2	10
CI7-BZ#170	ND		ug/kg	13.2	10
CI7-BZ#180	ND		ug/kg	13.2	10
CI7-BZ#187	17.2		ug/kg	13.2	10
CI8-BZ#195	ND		ug/kg	13.2	10
CI9-BZ#206	ND		ug/kg	13.2	10
Cl10-BZ#209	ND		ug/kg	13.2	10

Surrogate	% Recovery	Qualifier	Acceptance Criteria	
BZ 198	112		30-150	
DBOB	86		30-150	



Project Name: NEW BEDFORD HARBOR Lab Number: L1005022

Project Number: TO-0010 Report Date: 04/23/10

SAMPLE RESULTS

Lab ID: L1005022-20 D
Client ID: S-10A-C007-0-0.5REP
Sample Location: NEW BEDFORD, MA

Matrix: Sediment Analytical Method: 1,8082

Analytical Date: 04/20/10 14:09

Date Collected:	04/07/10 10:40
Date Received:	04/07/10
Field Prep:	Not Specified
Extraction Method:	EPA 3540C
Extraction Date:	04/15/10 09:56
Cleanup Method1:	EPA 3630
Cleanup Date1:	04/16/10
Cleanup Method2:	

Parameter	Result	Qualifier	Units	RDL	Dilution Factor
PCB Congeners (NOAA List) - Mansfield Lab					
Cl2-BZ#8	73.4		ug/kg	13.2	10
Cl3-BZ#28	277	E	ug/kg	13.2	10
CI4-BZ#44	117	<u> </u>	ug/kg	13.2	10
CI4-BZ#52	338	E	ug/kg	13.2	10
CI4-BZ#66	124	<u> </u>	ug/kg	13.2	10
CI5-BZ#101	95.7		ug/kg ug/kg	13.2	10
CI5-BZ#105	14.1		ug/kg	13.2	10
Cl6-BZ#138	28.6		ug/kg	13.2	10
Cl6-BZ#153	36.9		ug/kg	13.2	10
010 BZ# 100	50.5		ug/kg	10.2	10

Surrogate	% Recovery	Qualifier	Acceptance Criteria	
BZ 198	112		30-150	
DBOB	86		30-150	



04/07/10 11:25

04/07/10

Project Name: Lab Number: **NEW BEDFORD HARBOR** L1005022

Project Number: Report Date: TO-0010 04/23/10

SAMPLE RESULTS

Lab ID: D2 L1005022-22 Client ID: S-10A-C010-0-0.5 Sample Location: NEW BEDFORD, MA

Matrix: Sediment Analytical Method: 1,8082

Analytical Date: 04/22/10 09:47

Analyst: NS 99% Percent Solids:

Field Prep:	Not Specified
Extraction Method:	EPA 3540C
Extraction Date:	04/15/10 09:56
Cleanup Method1:	EPA 3630
Cleanup Date1:	04/16/10
Cleanup Method2:	

Date Collected:

Date Received:

Parameter	Result	Qualifier	Units	RDL	Dilution Factor
PCB Congeners (NOAA List) - Mansfield Lab					
Cl2-BZ#8	154		ug/kg	66.0	50
Cl3-BZ#18	328		ug/kg	66.0	50
Cl4-BZ#52	699		ug/kg	66.0	50
CI5-BZ#118	159		ug/kg	66.0	50

04/07/10 11:25

Not Specified

04/15/10 09:56

EPA 3540C

EPA 3630

04/16/10

50

50

04/07/10

Project Name: NEW BEDFORD HARBOR Lab Number: L1005022

Project Number: TO-0010 Report Date: 04/23/10

Result

714

296

282

223

Qualifier

SAMPLE RESULTS

Lab ID: L1005022-22 D2
Client ID: S-10A-C010-0-0.5
Sample Location: NEW BEDFORD, MA

Matrix: Sediment Analytical Method: 1,8082

Analytical Date: 04/22/10 09:47

PCB Congeners (NOAA List) - Mansfield Lab

Analyst: NS Percent Solids: 99%

Parameter

CI3-BZ#28

CI4-BZ#44

CI4-BZ#66

CI5-BZ#101

Cleanup Method2:					
Units	RDL	Dilution Factor			
ug/kg ug/kg	66.0 66.0	50			

66.0

66.0

ug/kg

ug/kg

Date Collected:

Date Received:

Extraction Method:

Cleanup Method1:

Extraction Date:

Cleanup Date1:

Field Prep:

- - - -

Project Name: NEW BEDFORD HARBOR Lab Number: L1005022

Project Number: TO-0010 Report Date: 04/23/10

SAMPLE RESULTS

Lab ID: L1005022-22 D
Client ID: S-10A-C010-0-0.5
Sample Location: NEW BEDFORD, MA

Matrix: Sediment
Analytical Method: 1,8082
Analytical Date: 04/20/10 15:31

Analyst: NS Percent Solids: 99% Date Collected: 04/07/10 11:25
Date Received: 04/07/10
Field Prep: Not Specified
Extraction Method: EPA 3540C
Extraction Date: 04/15/10 09:56
Cleanup Method1: EPA 3630
Cleanup Date1: 04/16/10

Cleanup Method2:

Parameter	Result	Qualifier	Units	RDL	Dilution Factor
PCB Congeners (NOAA List) - Mansfield Lab					
Cl2-BZ#8	404	E	ug/kg	13.2	10
Cl3-BZ#18	760	E	ug/kg	13.2	10
CI4-BZ#52	1670	Е	ug/kg	13.2	10
CI5-BZ#118	423	E	ug/kg	13.2	10
Cl6-BZ#128	83.9		ug/kg	13.2	10
CI7-BZ#170	47.3		ug/kg	13.2	10
CI7-BZ#180	67.2		ug/kg	13.2	10
CI7-BZ#187	86.3		ug/kg	13.2	10
Cl8-BZ#195	ND		ug/kg	13.2	10
Cl9-BZ#206	ND		ug/kg	13.2	10
Cl10-BZ#209	ND		ug/kg	13.2	10

DBOB 61 30-150 BZ 198 143 30-150



Project Name:NEW BEDFORD HARBORLab Number:L1005022

Project Number: TO-0010 Report Date: 04/23/10

SAMPLE RESULTS

Lab ID: L1005022-22 D
Client ID: S-10A-C010-0-0.5
Sample Location: NEW BEDFORD, MA

Matrix: Sediment
Analytical Method: 1,8082
Analytical Date: 04/20/10 15:31

Analyst: NS Percent Solids: 99% Date Collected: 04/07/10 11:25 Date Received: 04/07/10 Field Prep: Not Specified Extraction Method: EPA 3540C **Extraction Date:** 04/15/10 09:56 Cleanup Method1: EPA 3630 Cleanup Date1: 04/16/10 Cleanup Method2: - - - -

Result	Qualifier	Units	RDL	Dilution Factor
1280	E	ug/kg	13.2	10
589	E	ug/kg	13.2	10
576	E	ug/kg	13.2	10
439	E	ug/kg	13.2	10
72.3		ug/kg	13.2	10
140		ug/kg	13.2	10
246		ug/kg	13.2	10
	1280 589 576 439 72.3	1280 E 589 E 576 E 439 E 72.3	1280 E ug/kg 589 E ug/kg 576 E ug/kg 439 E ug/kg 72.3 ug/kg 140 ug/kg	1280 E ug/kg 13.2 589 E ug/kg 13.2 576 E ug/kg 13.2 439 E ug/kg 13.2 72.3 ug/kg 13.2 140 ug/kg 13.2

Surrogate	% Recovery	Qualifier	Acceptance Criteria	
DBOB	61		30-150	
BZ 198	143		30-150	



04/07/10 11:35

Not Specified

04/16/10 11:04

EPA 3540C

EPA 3630

04/19/10

100

- - - -

04/07/10

Date Collected:

Date Received:

Extraction Method:

Cleanup Method1:

Cleanup Method2:

136

Extraction Date:

Cleanup Date1:

ug/kg

Field Prep:

Project Name:NEW BEDFORD HARBORLab Number:L1005022

Project Number: TO-0010 Report Date: 04/23/10

SAMPLE RESULTS

Lab ID: L1005022-24 D2
Client ID: S-10A-C011-0-0.5
Sample Location: NEW BEDFORD, MA

Matrix: Sediment Analytical Method: 1,8082

Analytical Date: 04/22/10 10:28

Analyst: NS Percent Solids: 97%

CI6-BZ#138

Parameter	Result	Qualifier	Units	RDL	Dilution Facto
PCB Congeners (NOAA List) - Mansfield Lab					
CI2-BZ#8	404		ug/kg	136	100
Cl3-BZ#18	836		ug/kg	136	100
Cl4-BZ#52	1600		ug/kg	136	100
CI5-BZ#118	345		ug/kg	136	100

272



04/07/10 11:35

Not Specified

04/16/10 11:04

EPA 3540C

EPA 3630

04/19/10

04/07/10

Date Collected:

Date Received:

Extraction Method:

Cleanup Method1:

Cleanup Method2:

Extraction Date:

Cleanup Date1:

Field Prep:

Project Name: NEW BEDFORD HARBOR Lab Number: L1005022

Project Number: TO-0010 Report Date: 04/23/10

SAMPLE RESULTS

Lab ID: L1005022-24 D2
Client ID: S-10A-C011-0-0.5
Sample Location: NEW BEDFORD, MA

Matrix: Sediment Analytical Method: 1,8082

Analytical Date: 04/22/10 10:28

Parameter	Result	Qualifier	Units	RDL	Dilution Factor
PCB Congeners (NOAA List) - Mansfield Lab					
CI3-BZ#28	1520		ug/kg	136	100
Cl4-BZ#44	645		ug/kg	136	100
Cl4-BZ#66	634		ug/kg	136	100
CI5-BZ#101	505		ug/kg	136	100



Project Name: NEW BEDFORD HARBOR Lab Number: L1005022

Project Number: TO-0010 Report Date: 04/23/10

SAMPLE RESULTS

Lab ID: L1005022-24 D
Client ID: S-10A-C011-0-0.5
Sample Location: NEW BEDFORD, MA

Matrix: Sediment Analytical Method: 1,8082

Analytical Date: 04/20/10 23:42

Date Collected:	04/07/10 11:35
Date Received:	04/07/10
Field Prep:	Not Specified
Extraction Method:	EPA 3540C
Extraction Date:	04/16/10 11:04
Cleanup Method1:	EPA 3630
Cleanup Date1:	04/19/10
Cleanup Method2:	

Parameter	Result	Qualifier	Units	RDL	Dilution Factor
PCB Congeners (NOAA List) - Mansfield Lab					
Cl2-BZ#8	385	E	ug/kg	13.6	10
CI3-BZ#18	748	E	ug/kg	13.6	10
CI4-BZ#52	1580	E	ug/kg	13.6	10
CI5-BZ#118	358	Е	ug/kg	13.6	10
CI6-BZ#128	62.8		ug/kg	13.6	10
Cl6-BZ#138	273	E	ug/kg	13.6	10
CI7-BZ#170	43.6		ug/kg	13.6	10
CI7-BZ#180	58.2		ug/kg	13.6	10
CI7-BZ#187	75.7		ug/kg	13.6	10
CI9-BZ#206	ND		ug/kg	13.6	10
CI10-BZ#209	ND		ug/kg	13.6	10

Surrogate	% Recovery	Qualifier	Acceptance Criteria	
BZ 198	111		30-150	
DBOB	48		30-150	



Project Name: NEW BEDFORD HARBOR Lab Number: L1005022

Project Number: TO-0010 Report Date: 04/23/10

SAMPLE RESULTS

Lab ID: L1005022-24 D
Client ID: S-10A-C011-0-0.5
Sample Location: NEW BEDFORD, MA

Matrix: Sediment Analytical Method: 1,8082

Analytical Date: 04/20/10 23:42

Date Collected:	04/07/10 11:35
Date Received:	04/07/10
Field Prep:	Not Specified
Extraction Method:	EPA 3540C
Extraction Date:	04/16/10 11:04
Cleanup Method1:	EPA 3630
Cleanup Date1:	04/19/10
Cleanup Method2:	

Parameter	Result	Qualifier	Units	RDL	Dilution Factor
PCB Congeners (NOAA List) - Mansfield Lab					
CI3-BZ#28	1190	E	ug/kg	13.6	10
CI4-BZ#44	519	E	ug/kg	13.6	10
CI4-BZ#66	517	E	ug/kg	13.6	10
CI5-BZ#101	430	E	ug/kg	13.6	10
Cl5-BZ#105	58.6		ug/kg	13.6	10
Cl6-BZ#153	238		ug/kg	13.6	10
CI8-BZ#195	ND		ug/kg	13.6	10

Surrogate	% Recovery	Qualifier	Acceptance Criteria	
BZ 198	111		30-150	
DBOB	48		30-150	



04/07/10 11:50

Not Specified

04/16/10 11:04

EPA 3540C

EPA 3630

04/19/10

100

100

04/07/10

Project Name: NEW BEDFORD HARBOR Lab Number: L1005022

Project Number: TO-0010 Report Date: 04/23/10

Result

353

800

1780

407

SAMPLE RESULTS

Lab ID: L1005022-26 D2
Client ID: S-10A-C012-0-0.5
Sample Location: NEW BEDFORD, MA

Matrix: Sediment Analytical Method: 1,8082

Analytical Date: 04/22/10 11:09

PCB Congeners (NOAA List) - Mansfield Lab

Analyst: NS Percent Solids: 98%

Parameter

CI2-BZ#8

CI3-BZ#18

CI4-BZ#52

CI5-BZ#118

	Cleanup Method2:					
Qualifier	Units	RDL	Dilution Factor			
	ug/kg	134	100			
	ug/kg	134	100			

134

134

Date Collected:

Date Received:

Extraction Method:

Cleanup Method1:

Extraction Date:

Cleanup Date1:

ug/kg

ug/kg

Field Prep:

Project Name:NEW BEDFORD HARBORLab Number:L1005022

Project Number: TO-0010 Report Date: 04/23/10

SAMPLE RESULTS

Lab ID: L1005022-26 D2
Client ID: S-10A-C012-0-0.5
Sample Location: NEW BEDFORD, MA

Matrix: Sediment Analytical Method: 1,8082

Analytical Date: 04/22/10 11:09

Date Collected:	04/07/10 11:50
Date Received:	04/07/10
Field Prep:	Not Specified
Extraction Method:	EPA 3540C
Extraction Date:	04/16/10 11:04
Cleanup Method1:	EPA 3630
Cleanup Date1:	04/19/10
Cleanup Method2:	

Parameter	Result	Qualifier	Units	RDL	Dilution Factor		
PCB Congeners (NOAA List) - Mansfield Lab							
CIO DZ/IOO	4700			404	100		
Cl3-BZ#28	1790		ug/kg	134	100		
Cl4-BZ#44	747		ug/kg	134	100		
CI4-BZ#66	725		ug/kg	134	100		
Cl5-BZ#101	581		ug/kg	134	100		
Cl6-BZ#153	411		ug/kg	134	100		



Project Name:NEW BEDFORD HARBORLab Number:L1005022

Project Number: TO-0010 Report Date: 04/23/10

SAMPLE RESULTS

Lab ID: L1005022-26 D
Client ID: S-10A-C012-0-0.5
Sample Location: NEW BEDFORD, MA

Matrix: Sediment Analytical Method: 1,8082

Analytical Date: 04/21/10 00:23

Date Collected:	04/07/10 11:50
Date Received:	04/07/10
Field Prep:	Not Specified
Extraction Method:	EPA 3540C
Extraction Date:	04/16/10 11:04
Cleanup Method1:	EPA 3630
Cleanup Date1:	04/19/10
Cleanup Method2:	

Result	Qualifier	Units	RDL	Dilution Factor
401	E	ug/kg	13.4	10
589	E	ug/kg	13.4	10
2130	E	ug/kg	13.4	10
501	Е	ug/kg	13.4	10
60.6		ug/kg	13.4	10
83.4		ug/kg	13.4	10
105		ug/kg	13.4	10
14.5		ug/kg	13.4	10
	401 589 2130 501 60.6 83.4 105	401 E 589 E 2130 E 501 E 60.6 83.4 105	401 E ug/kg 589 E ug/kg 2130 E ug/kg 501 E ug/kg 60.6 ug/kg 83.4 ug/kg 105 ug/kg	401 E ug/kg 13.4 589 E ug/kg 13.4 2130 E ug/kg 13.4 501 E ug/kg 13.4 60.6 ug/kg 13.4 83.4 ug/kg 13.4 105 ug/kg 13.4

DBOB	52	30-150
BZ 198	138	30-150



Project Name: NEW BEDFORD HARBOR Lab Number: L1005022

Project Number: TO-0010 Report Date: 04/23/10

SAMPLE RESULTS

Lab ID: L1005022-26 D
Client ID: S-10A-C012-0-0.5
Sample Location: NEW BEDFORD, MA

Matrix: Sediment Analytical Method: 1,8082

Analytical Date: 04/21/10 00:23

Date Collected:	04/07/10 11:50
Date Received:	04/07/10
Field Prep:	Not Specified
Extraction Method:	EPA 3540C
Extraction Date:	04/16/10 11:04
Cleanup Method1:	EPA 3630
Cleanup Date1:	04/19/10
Cleanup Method2:	

Parameter	Result	Qualifier	Units	RDL	Dilution Factor
PCB Congeners (NOAA List) - Mansfield Lab					
Cl3-BZ#28	1410	E	ug/kg	13.4	10
CI4-BZ#44	657	E	ug/kg	13.4	10
CI4-BZ#66	663	E	ug/kg	13.4	10
CI5-BZ#101	534	E	ug/kg	13.4	10
Cl5-BZ#105	76.5		ug/kg	13.4	10
Cl6-BZ#128	37.1		ug/kg	13.4	10
Cl6-BZ#138	156		ug/kg	13.4	10
Cl6-BZ#153	299	Е	ug/kg	13.4	10
Cl8-BZ#195	ND		ug/kg	13.4	10
Cl10-BZ#209	ND		ug/kg	13.4	10

Surrogate	% Recovery	Qualifier	Acceptance Criteria	
DBOB	52		30-150	
BZ 198	138		30-150	



Project Name:NEW BEDFORD HARBORLab Number:L1005022

Project Number: TO-0010 Report Date: 04/23/10

SAMPLE RESULTS

Lab ID: L1005022-28 D2
Client ID: S-10A-C013-0-0.5
Sample Location: NEW BEDFORD, MA

Matrix: Sediment Analytical Method: 1,8082

Analytical Date: 04/21/10 19:26

Date Collected:	04/07/10 12:00
Date Received:	04/07/10
Field Prep:	Not Specified
Extraction Method:	EPA 3540C
Extraction Date:	04/16/10 11:04
Cleanup Method1:	EPA 3630
Cleanup Date1:	04/19/10
Cleanup Method2:	

Parameter	Result	Qualifier	Units	RDL	Dilution Factor
PCB Congeners (NOAA List) - Mansfield Lab					
Cl3-BZ#28	337		ug/kg	33.2	25
CI4-BZ#52	357		ug/kg	33.2	25



Project Name:NEW BEDFORD HARBORLab Number:L1005022

Project Number: TO-0010 Report Date: 04/23/10

SAMPLE RESULTS

Lab ID: L1005022-28 D
Client ID: S-10A-C013-0-0.5
Sample Location: NEW BEDFORD, MA

Matrix: Sediment Analytical Method: 1,8082

Analytical Date: 04/21/10 01:04

Analyst: NS Percent Solids: 100% Date Collected: 04/07/10 12:00 Date Received: 04/07/10 Field Prep: Not Specified Extraction Method: EPA 3540C **Extraction Date:** 04/16/10 11:04 Cleanup Method1: EPA 3630 Cleanup Date1: 04/19/10 Cleanup Method2: - - - -

Parameter	Result	Qualifier	Units	RDL	Dilution Factor
PCB Congeners (NOAA List) - Mansfield La	b				
CI3-BZ#18	172		ug/kg	13.3	10
CI5-BZ#101	238		ug/kg	13.3	10
CI5-BZ#118	151		ug/kg	13.3	10
Cl6-BZ#128	33.7		ug/kg	13.3	10
Cl6-BZ#138	119		ug/kg	13.3	10
CI7-BZ#170	18.8		ug/kg	13.3	10
CI7-BZ#180	24.1		ug/kg	13.3	10
Cl9-BZ#206	ND		ug/kg	13.3	10
Cl10-BZ#209	ND		ug/kg	13.3	10

DBOB	79	30-150
BZ 198	114	30-150



Project Name:NEW BEDFORD HARBORLab Number:L1005022

Project Number: TO-0010 Report Date: 04/23/10

SAMPLE RESULTS

Lab ID: L1005022-28 D
Client ID: S-10A-C013-0-0.5
Sample Location: NEW BEDFORD, MA

Matrix: Sediment Analytical Method: 1,8082

Analytical Date: 04/21/10 01:04

Date Collected:	04/07/10 12:00
Date Received:	04/07/10
Field Prep:	Not Specified
Extraction Method:	EPA 3540C
Extraction Date:	04/16/10 11:04
Cleanup Method1:	EPA 3630
Cleanup Date1:	04/19/10
Cleanup Method2:	

Parameter	Result	Qualifier	Units	RDL	Dilution Factor
PCB Congeners (NOAA List) - Mansfield Lab)				
CI2-BZ#8	80.7		ug/kg	13.3	10
Cl3-BZ#28	484	E	ug/kg	13.3	10
CI4-BZ#44	185		ug/kg	13.3	10
Cl4-BZ#52	500	E	ug/kg	13.3	10
Cl4-BZ#66	228		ug/kg	13.3	10
Cl5-BZ#105	37.5		ug/kg	13.3	10
Cl6-BZ#153	77.0		ug/kg	13.3	10
CI7-BZ#187	29.6		ug/kg	13.3	10
Cl8-BZ#195	ND		ug/kg	13.3	10

Surrogate	% Recovery	Qualifier	Acceptance Criteria	
DBOB	79		30-150	
BZ 198	114		30-150	



Project Name:NEW BEDFORD HARBORLab Number:L1005022

Project Number: TO-0010 Report Date: 04/23/10

SAMPLE RESULTS

 Lab ID:
 L1005022-30
 D2

 Client ID:
 S-10A-C014-0-0.5

 Sample Location:
 NEW BEDFORD, MA

Matrix: Sediment Analytical Method: 1,8082

Analytical Date: 04/21/10 20:07

Analyst: NS Percent Solids: 99% Date Collected: 04/07/10 12:15 Date Received: 04/07/10 Field Prep: Not Specified Extraction Method: EPA 3540C **Extraction Date:** 04/16/10 11:04 Cleanup Method1: EPA 3630 Cleanup Date1: 04/19/10 Cleanup Method2: - - - -

Parameter	Result	Qualifier	Units	RDL	Dilution Factor
PCB Congeners (NOAA List) - Mansfield Lab					
CI3-BZ#18	161		ug/kg	33.5	25



Project Name:NEW BEDFORD HARBORLab Number:L1005022

Project Number: TO-0010 Report Date: 04/23/10

SAMPLE RESULTS

 Lab ID:
 L1005022-30
 D2

 Client ID:
 S-10A-C014-0-0.5

 Sample Location:
 NEW BEDFORD, MA

Matrix: Sediment Analytical Method: 1,8082

Analytical Date: 04/21/10 20:07

Date Collected:	04/07/10 12:15
Date Received:	04/07/10
Field Prep:	Not Specified
Extraction Method:	EPA 3540C
Extraction Date:	04/16/10 11:04
Cleanup Method1:	EPA 3630
Cleanup Date1:	04/19/10
Cleanup Method2:	

Parameter	Result	Qualifier	Units	RDL	Dilution Factor
PCB Congeners (NOAA List) - Mansfield Lab					
Cl3-BZ#28	351		ug/kg	33.5	25
Cl4-BZ#52	388		ug/kg	33.5	25



Project Name:NEW BEDFORD HARBORLab Number:L1005022

Project Number: TO-0010 Report Date: 04/23/10

SAMPLE RESULTS

Lab ID: L1005022-30 D
Client ID: S-10A-C014-0-0.5
Sample Location: NEW BEDFORD, MA

Matrix: Sediment Analytical Method: 1,8082

Analytical Date: 04/21/10 01:44

Analyst: NS Percent Solids: 99% Date Collected: 04/07/10 12:15 Date Received: 04/07/10 Field Prep: Not Specified Extraction Method: EPA 3540C **Extraction Date:** 04/16/10 11:04 Cleanup Method1: EPA 3630 Cleanup Date1: 04/19/10 Cleanup Method2: - - - -

Result	Qualifier	Units	RDL	Dilution Factor			
PCB Congeners (NOAA List) - Mansfield Lab							
275	E	ug/kg	13.4	10			
214		ug/kg	13.4	10			
121		ug/kg	13.4	10			
14.7		ug/kg	13.4	10			
20.8		ug/kg	13.4	10			
26.8		ug/kg	13.4	10			
ND		ug/kg	13.4	10			
	275 214 121 14.7 20.8 26.8	275 E 214 121 14.7 20.8 26.8	275 E ug/kg 214 ug/kg 121 ug/kg 14.7 ug/kg 20.8 ug/kg 26.8 ug/kg	275 E ug/kg 13.4 214 ug/kg 13.4 121 ug/kg 13.4 14.7 ug/kg 13.4 20.8 ug/kg 13.4 26.8 ug/kg 13.4			

DBOB	77	30-150
BZ 198	108	30-150



Project Name: NEW BEDFORD HARBOR Lab Number: L1005022

Project Number: TO-0010 Report Date: 04/23/10

SAMPLE RESULTS

Lab ID: L1005022-30 D
Client ID: S-10A-C014-0-0.5
Sample Location: NEW BEDFORD, MA

Matrix: Sediment Analytical Method: 1,8082

Analytical Date: 04/21/10 01:44

Date Collected:	04/07/10 12:15
Date Received:	04/07/10
Field Prep:	Not Specified
Extraction Method:	EPA 3540C
Extraction Date:	04/16/10 11:04
Cleanup Method1:	EPA 3630
Cleanup Date1:	04/19/10
Cleanup Method2:	

Parameter	Result	Qualifier	Units	RDL	Dilution Factor
PCB Congeners (NOAA List) - Mansfield Lat)				
Cl2-BZ#8	130		ug/kg	13.4	10
Cl3-BZ#28	501	Е	ug/kg	13.4	10
Cl4-BZ#44	210		ug/kg	13.4	10
Cl4-BZ#52	571	Е	ug/kg	13.4	10
Cl4-BZ#66	192		ug/kg	13.4	10
Cl5-BZ#105	23.4		ug/kg	13.4	10
Cl6-BZ#128	ND		ug/kg	13.4	10
Cl6-BZ#138	45.7		ug/kg	13.4	10
Cl6-BZ#153	66.8		ug/kg	13.4	10
Cl8-BZ#195	ND		ug/kg	13.4	10
Cl9-BZ#206	ND		ug/kg	13.4	10

Surrogate	% Recovery	Qualifier	Acceptance Criteria	
DBOB	77		30-150	
BZ 198	108		30-150	



Project Name: NEW BEDFORD HARBOR Lab Number: L1005022

Project Number: TO-0010 Report Date: 04/23/10

SAMPLE RESULTS

Lab ID: L1005022-32
Client ID: S-10A-C015-0-0.5
Sample Location: NEW BEDFORD, MA

Matrix: Sediment Analytical Method: 1,8082

Analytical Date: 04/21/10 20:48

Date Collected:	04/07/10 12:55
Date Received:	04/07/10
Field Prep:	Not Specified
Extraction Method:	EPA 3540C
Extraction Date:	04/16/10 11:04
Cleanup Method1:	EPA 3630
Cleanup Date1:	04/19/10
Cleanup Method2:	

Result	Qualifier	Units	RDL	Dilution Factor
Lab				
3.58		ug/kg	1.32	1
10.9		ug/kg	1.32	1
9.81		ug/kg	1.32	1
8.10		ug/kg	1.32	1
1.56		ug/kg	1.32	1
5.92		ug/kg	1.32	1
ND		ug/kg	1.32	1
ND		ug/kg	1.32	1
ND		ug/kg	1.32	1
ND		ug/kg	1.32	1
ND		ug/kg	1.32	1
	3.58 10.9 9.81 8.10 1.56 5.92 ND ND ND ND	3.58 10.9 9.81 8.10 1.56 5.92 ND ND ND ND	3.58 ug/kg 10.9 ug/kg 9.81 ug/kg 8.10 ug/kg 1.56 ug/kg 5.92 ug/kg ND ug/kg ND ug/kg ND ug/kg ND ug/kg ND ug/kg	3.58

Surrogate	% Recovery	Qualifier	Acceptance Criteria	
BZ 198	88		30-150	
DBOB	86		30-150	



Project Name: NEW BEDFORD HARBOR Lab Number: L1005022

Project Number: TO-0010 Report Date: 04/23/10

SAMPLE RESULTS

Lab ID: L1005022-32
Client ID: S-10A-C015-0-0.5
Sample Location: NEW BEDFORD, MA

Matrix: Sediment Analytical Method: 1,8082

Analytical Date: 04/21/10 20:48

Analyst: NS Percent Solids: 99%

Date Collected:	04/07/10 12:55
Date Received:	04/07/10
Field Prep:	Not Specified
Extraction Method:	EPA 3540C
Extraction Date:	04/16/10 11:04
Cleanup Method1:	EPA 3630
Cleanup Date1:	04/19/10
Cleanup Method2:	

Parameter	Result	Qualifier	Units	RDL	Dilution Factor
PCB Congeners (NOAA List) - Mansfield Lab					
Cl2-BZ#8	1.40		ug/kg	1.32	1
CI3-BZ#28	12.1		ug/kg	1.32	1
CI4-BZ#44	4.26		ug/kg	1.32	1
CI4-BZ#66	6.90		ug/kg	1.32	1
CI5-BZ#105	3.02		ug/kg	1.32	1
CI6-BZ#153	2.24		ug/kg	1.32	1
CI7-BZ#187	ND		ug/kg	1.32	1

Surrogate	% Recovery	Qualifier	Acceptance Criteria	
BZ 198	88		30-150	
DBOB	86		30-150	



Project Name: NEW BEDFORD HARBOR Lab Number: L1005022

Project Number: TO-0010 Report Date: 04/23/10

SAMPLE RESULTS

Lab ID: L1005022-34
Client ID: S-10A-C016-0-0.5
Sample Location: NEW BEDFORD, MA

Matrix: Sediment Analytical Method: 1,8082

Analytical Date: 04/21/10 21:29

Analyst: NS Percent Solids: 100%

Date Collected:	04/07/10 13:05
Date Received:	04/07/10
Field Prep:	Not Specified
Extraction Method:	EPA 3540C
Extraction Date:	04/16/10 11:04
Cleanup Method1:	EPA 3630
Cleanup Date1:	04/19/10
Cleanup Method2:	

Parameter	Result	Qualifier	Units	RDL	Dilution Factor
PCB Congeners (NOAA List) - Mansfield Lab					
CI2-BZ#8	1.53		ug/kg	1.31	1
Cl3-BZ#18	6.61		ug/kg	1.31	1
Cl4-BZ#44	20.7		ug/kg	1.31	1
Cl5-BZ#101	64.8	Е	ug/kg	1.31	1
CI5-BZ#118	65.9	Е	ug/kg	1.31	1
Cl6-BZ#128	16.4		ug/kg	1.31	1
Cl6-BZ#138	58.4	Е	ug/kg	1.31	1
CI7-BZ#170	7.34		ug/kg	1.31	1
CI7-BZ#180	10.4		ug/kg	1.31	1
CI7-BZ#187	5.52		ug/kg	1.31	1
Cl9-BZ#206	ND		ug/kg	1.31	1
Cl10-BZ#209	ND		ug/kg	1.31	1

Surrogate	% Recovery	Qualifier	Acceptance Criteria	
DBOB	69		30-150	
BZ 198	81		30-150	



Project Name:NEW BEDFORD HARBORLab Number:L1005022

Project Number: TO-0010 Report Date: 04/23/10

SAMPLE RESULTS

Lab ID: L1005022-34
Client ID: S-10A-C016-0-0.5
Sample Location: NEW BEDFORD, MA

Matrix: Sediment
Analytical Method: 1,8082

Analytical Date: 04/21/10 21:29

Analyst: NS Percent Solids: 100% Date Collected: 04/07/10 13:05
Date Received: 04/07/10
Field Prep: Not Specified
Extraction Method: EPA 3540C
Extraction Date: 04/16/10 11:04
Cleanup Method1: EPA 3630
Cleanup Date1: 04/19/10

Cleanup Method2: ----

Parameter	Result	Qualifier	Units	RDL	Dilution Facto
PCB Congeners (NOAA List) - Mans	sfield Lab				
Cl3-BZ#28	20.8		ug/kg	1.31	1
CI4-BZ#52	19.8		ug/kg	1.31	1
CI4-BZ#66	36.1	E	ug/kg	1.31	1
CI5-BZ#105	19.7		ug/kg	1.31	1
Cl6-BZ#153	9.02		ug/kg	1.31	1
CI8-BZ#195	ND		ug/kg	1.31	1

DBOB	69	30-150
BZ 198	81	30-150



Project Name:NEW BEDFORD HARBORLab Number:L1005022

Project Number: TO-0010 Report Date: 04/23/10

SAMPLE RESULTS

Lab ID: L1005022-34 D
Client ID: S-10A-C016-0-0.5
Sample Location: NEW BEDFORD, MA

Matrix: Sediment Analytical Method: 1,8082

Analytical Date: 04/20/10 16:12

Analyst: NS Percent Solids: 100% Date Collected: 04/07/10 13:05 Date Received: 04/07/10 Field Prep: Not Specified Extraction Method: EPA 3540C **Extraction Date:** 04/16/10 11:04 Cleanup Method1: EPA 3630 Cleanup Date1: 04/19/10 Cleanup Method2: - - - -

Parameter	Result	Qualifier	Units	RDL	Dilution Factor
PCB Congeners (NOAA List) - Mansfield Lab					
Cl5-BZ#101	104		ug/kg	13.1	10
CI5-BZ#118	98.1		ug/kg	13.1	10
CI6-BZ#138	82.6		ug/kg	13.1	10

Project Name:NEW BEDFORD HARBORLab Number:L1005022

Project Number: TO-0010 Report Date: 04/23/10

SAMPLE RESULTS

Lab ID: L1005022-34 D
Client ID: S-10A-C016-0-0.5
Sample Location: NEW BEDFORD, MA

Matrix: Sediment Analytical Method: 1,8082

Analytical Date: 04/20/10 16:12

Analyst: NS Percent Solids: 100% Date Collected: 04/07/10 13:05 Date Received: 04/07/10 Field Prep: Not Specified Extraction Method: EPA 3540C **Extraction Date:** 04/16/10 11:04 Cleanup Method1: EPA 3630 Cleanup Date1: 04/19/10 Cleanup Method2: - - - -

Parameter	Result	Qualifier	Units	RDL	Dilution Factor
PCB Congeners (NOAA List) - Mansfield Lab					
Cl4-BZ#66	100		ug/kg	13.1	10



Project Name:NEW BEDFORD HARBORLab Number:L1005022

Project Number: TO-0010 Report Date: 04/23/10

SAMPLE RESULTS

Lab ID: L1005022-37
Client ID: S-10A-C017-0-0.5
Sample Location: NEW BEDFORD, MA

Matrix: Sediment Analytical Method: 1,8082

Analytical Date: 04/21/10 22:10

Analyst: NS Percent Solids: 98%

Date Collected:	04/07/10 13:15
Date Received:	04/07/10
Field Prep:	Not Specified
Extraction Method:	EPA 3540C
Extraction Date:	04/16/10 11:04
Cleanup Method1:	EPA 3630
Cleanup Date1:	04/19/10
Cleanup Method2:	

Parameter	Result	Qualifier	Units	RDL	Dilution Factor
PCB Congeners (NOAA List) - Mansfield Lab					
Cl3-BZ#18	4.24		ug/kg	1.33	1
CI5-BZ#118	3.92		ug/kg	1.33	1
CI7-BZ#170	ND		ug/kg	1.33	1
CI7-BZ#180	ND		ug/kg	1.33	1
CI7-BZ#187	ND		ug/kg	1.33	1
CI8-BZ#195	ND		ug/kg	1.33	1
CI9-BZ#206	ND		ug/kg	1.33	1
CI10-BZ#209	ND		ug/kg	1.33	1

DBOB	103	30-150
BZ 198	87	30-150



Project Name:NEW BEDFORD HARBORLab Number:L1005022

Project Number: TO-0010 Report Date: 04/23/10

SAMPLE RESULTS

Lab ID: L1005022-37
Client ID: S-10A-C017-0-0.5
Sample Location: NEW BEDFORD, MA

Matrix: Sediment Analytical Method: 1,8082

Analytical Date: 04/21/10 22:10

Analyst: NS Percent Solids: 98%

Date Collected:	04/07/10 13:15
Date Received:	04/07/10
Field Prep:	Not Specified
Extraction Method:	EPA 3540C
Extraction Date:	04/16/10 11:04
Cleanup Method1:	EPA 3630
Cleanup Date1:	04/19/10
Cleanup Method2:	

Parameter	Result	Qualifier	Units	RDL	Dilution Factor
PCB Congeners (NOAA List) - Mansfield Lab					
CI2-BZ#8	9.62		ug/kg	1.33	1
Cl3-BZ#28	9.06		ug/kg	1.33	1
CI4-BZ#44	4.37		ug/kg	1.33	1
Cl4-BZ#52	9.70		ug/kg	1.33	1
Cl4-BZ#66	2.73		ug/kg	1.33	1
Cl5-BZ#101	3.40		ug/kg	1.33	1
CI5-BZ#105	1.37		ug/kg	1.33	1
Cl6-BZ#128	1.68		ug/kg	1.33	1
CI6-BZ#138	5.03		ug/kg	1.33	1
Cl6-BZ#153	1.85		ug/kg	1.33	1

Surrogate	% Recovery	Qualifier	Acceptance Criteria	
DBOB	103		30-150	
BZ 198	87		30-150	



Project Name: NEW BEDFORD HARBOR Lab Number: L1005022

Project Number: TO-0010 Report Date: 04/23/10

SAMPLE RESULTS

Lab ID: L1005022-40
Client ID: S-10A-C018-0-0.5
Sample Location: NEW BEDFORD, MA

Matrix: Sediment Analytical Method: 1,8082

Analytical Date: 04/21/10 22:51

Analyst: NS Percent Solids: 99%

Date Collected:	04/07/10 13:25
Date Received:	04/07/10
Field Prep:	Not Specified
Extraction Method:	EPA 3540C
Extraction Date:	04/16/10 11:04
Cleanup Method1:	EPA 3630
Cleanup Date1:	04/19/10
Cleanup Method2:	

Parameter	Result	Qualifier	Units	RDL	Dilution Factor
PCB Congeners (NOAA List) - Mansfield	Lab				
Olo P7//40	0.00			4.04	1
CI3-BZ#18	2.02		ug/kg	1.31	1
CI4-BZ#52	6.08		ug/kg	1.31	1
CI5-BZ#118	4.18		ug/kg	1.31	1
CI7-BZ#170	ND		ug/kg	1.31	1
CI7-BZ#180	ND		ug/kg	1.31	1
CI7-BZ#187	ND		ug/kg	1.31	1
CI8-BZ#195	ND		ug/kg	1.31	1
Cl9-BZ#206	ND		ug/kg	1.31	1
CI10-BZ#209	ND		ug/kg	1.31	1

DBOB	77	30-150
BZ 198	76	30-150



Project Name:NEW BEDFORD HARBORLab Number:L1005022

Project Number: TO-0010 Report Date: 04/23/10

SAMPLE RESULTS

Lab ID: L1005022-40
Client ID: S-10A-C018-0-0.5
Sample Location: NEW BEDFORD, MA

Matrix: Sediment Analytical Method: 1,8082

Analytical Date: 04/21/10 22:51

Analyst: NS Percent Solids: 99%

Date Collected:	04/07/10 13:25
Date Received:	04/07/10
Field Prep:	Not Specified
Extraction Method:	EPA 3540C
Extraction Date:	04/16/10 11:04
Cleanup Method1:	EPA 3630
Cleanup Date1:	04/19/10
Cleanup Method2:	

Parameter	Result	Qualifier	Units	RDL	Dilution Factor
PCB Congeners (NOAA List) - Mansfield Lab					
Cl2-BZ#8	3.98		ug/kg	1.31	1
Cl3-BZ#28	5.54		ug/kg	1.31	1
CI4-BZ#44	2.47		ug/kg	1.31	1
CI4-BZ#66	2.22		ug/kg	1.31	1
Cl5-BZ#101	3.20		ug/kg	1.31	1
CI5-BZ#105	ND		ug/kg	1.31	1
CI6-BZ#128	1.32		ug/kg	1.31	1
CI6-BZ#138	4.20		ug/kg	1.31	1
CI6-BZ#153	1.73		ug/kg	1.31	1

Surrogate	% Recovery	Qualifier	Acceptance Criteria	
DBOB	77		30-150	
BZ 198	76		30-150	

04/07/10 13:35

Not Specified

04/16/10 11:04

EPA 3540C

EPA 3630

04/19/10

50

04/07/10

Date Collected:

Date Received:

Extraction Method:

Cleanup Method1:

Cleanup Method2:

66.7

Extraction Date:

Cleanup Date1:

ug/kg

Field Prep:

Project Name:NEW BEDFORD HARBORLab Number:L1005022

Project Number: TO-0010 Report Date: 04/23/10

SAMPLE RESULTS

Lab ID: L1005022-42 D2
Client ID: S-10A-C019-0-0.5
Sample Location: NEW BEDFORD, MA

Matrix: Sediment Analytical Method: 1,8082

Analytical Date: 04/22/10 11:49

Analyst: NS Percent Solids: 99%

CI6-BZ#138

Parameter	Result	Qualifier	Units	RDL	Dilution Factor
PCB Congeners (NOAA List) - Mansfield Lab					
Cl3-BZ#18	442		ug/kg	66.7	50
Cl4-BZ#44	348		ug/kg	66.7	50
Cl4-BZ#52	884		ug/kg	66.7	50
Cl5-BZ#101	851		ug/kg	66.7	50
Cl5-BZ#105	222		ug/kg	66.7	50
CI5-BZ#118	728		ug/kg	66.7	50

679

Project Name:NEW BEDFORD HARBORLab Number:L1005022

Project Number: TO-0010 Report Date: 04/23/10

SAMPLE RESULTS

Lab ID: L1005022-42 D2
Client ID: S-10A-C019-0-0.5
Sample Location: NEW BEDFORD, MA

Matrix: Sediment Analytical Method: 1,8082

Analytical Date: 04/22/10 11:49

Analyst: NS Percent Solids: 99%

Date Collected:	04/07/10 13:35
Date Received:	04/07/10
Field Prep:	Not Specified
Extraction Method:	EPA 3540C
Extraction Date:	04/16/10 11:04
Cleanup Method1:	EPA 3630
Cleanup Date1:	04/19/10
Cleanup Method2:	

Parameter	Result	Qualifier	Units	RDL	Dilution Factor
PCB Congeners (NOAA List) - Mansfield Lab					
Cl3-BZ#28	558		ug/kg	66.7	50
CI4-BZ#66	718		ug/kg	66.7	50
CI6-BZ#153	348		ug/kg	66.7	50

Project Name: NEW BEDFORD HARBOR Lab Number: L1005022

Project Number: TO-0010 Report Date: 04/23/10

SAMPLE RESULTS

Lab ID: L1005022-42 D
Client ID: S-10A-C019-0-0.5
Sample Location: NEW BEDFORD, MA

Matrix: Sediment Analytical Method: 1,8082

Analytical Date: 04/20/10 18:15

Analyst: NS Percent Solids: 99%

Date Collected:	04/07/10 13:35
Date Received:	04/07/10
Field Prep:	Not Specified
Extraction Method:	EPA 3540C
Extraction Date:	04/16/10 11:04
Cleanup Method1:	EPA 3630
Cleanup Date1:	04/19/10
Cleanup Method2:	

Parameter	Result	Qualifier	Units	RDL	Dilution Factor
PCB Congeners (NOAA List) - Mansfield L	ab				
CI2-BZ#8	72.6		ug/kg	13.3	10
Cl3-BZ#18	459	Е	ug/kg	13.3	10
CI4-BZ#44	384	Е	ug/kg	13.3	10
Cl4-BZ#52	987	Е	ug/kg	13.3	10
CI5-BZ#101	934	Е	ug/kg	13.3	10
CI5-BZ#105	268	Е	ug/kg	13.3	10
CI5-BZ#118	852	Е	ug/kg	13.3	10
Cl6-BZ#128	230		ug/kg	13.3	10
Cl6-BZ#138	810	Е	ug/kg	13.3	10
CI7-BZ#170	118		ug/kg	13.3	10
CI7-BZ#180	156		ug/kg	13.3	10
CI7-BZ#187	75.1		ug/kg	13.3	10
Cl8-BZ#195	ND		ug/kg	13.3	10
Cl9-BZ#206	ND		ug/kg	13.3	10
Cl10-BZ#209	ND		ug/kg	13.3	10

Surrogate	% Recovery	Qualifier	Acceptance Criteria	
DBOB	96		30-150	
BZ 198	138		30-150	



Project Name:NEW BEDFORD HARBORLab Number:L1005022

Project Number: TO-0010 Report Date: 04/23/10

SAMPLE RESULTS

Lab ID: L1005022-42 D
Client ID: S-10A-C019-0-0.5
Sample Location: NEW BEDFORD, MA

Matrix: Sediment Analytical Method: 1,8082

Analytical Date: 04/20/10 18:15

Analyst: NS Percent Solids: 99% Date Collected: 04/07/10 13:35 Date Received: 04/07/10 Field Prep: Not Specified Extraction Method: EPA 3540C **Extraction Date:** 04/16/10 11:04 Cleanup Method1: EPA 3630 Cleanup Date1: 04/19/10 Cleanup Method2: - - - -

Parameter	Result	Qualifier	Units	RDL	Dilution Factor
PCB Congeners (NOAA List) - Mansfield Lab					
Cl3-BZ#28	296	E	ug/kg	13.3	10
CI4-BZ#66	403	E	ug/kg	13.3	10
CI6-BZ#153	172	E	ug/kg	13.3	10
DBOB	96		30-15	0	
BZ 198	138		30-15	0	



Project Name:NEW BEDFORD HARBORLab Number:L1005022

Project Number: TO-0010 Report Date: 04/23/10

SAMPLE RESULTS

Lab ID: L1005022-44
Client ID: S-10A-C020-0-0.5
Sample Location: NEW BEDFORD, MA

Matrix: Sediment Analytical Method: 1,8082

Analytical Date: 04/22/10 00:12

Analyst: NS Percent Solids: 99% Date Collected: 04/07/10 13:45 Date Received: 04/07/10 Field Prep: Not Specified Extraction Method: EPA 3540C **Extraction Date:** 04/16/10 11:04 Cleanup Method1: EPA 3630 Cleanup Date1: 04/19/10 Cleanup Method2: - - - -

Parameter	Result	Qualifier	Units	RDL	Dilution Factor
PCB Congeners (NOAA List) - Mansfield L	ab				
Olo P7//40	4.00			4.00	
CI3-BZ#18	1.96		ug/kg	1.32	1
CI5-BZ#118	2.83		ug/kg	1.32	1
CI6-BZ#128	ND		ug/kg	1.32	1
CI7-BZ#170	ND		ug/kg	1.32	1
CI7-BZ#180	ND		ug/kg	1.32	1
CI7-BZ#187	ND		ug/kg	1.32	1
CI8-BZ#195	ND		ug/kg	1.32	1
Cl9-BZ#206	ND		ug/kg	1.32	1
CI10-BZ#209	ND		ug/kg	1.32	1

DBOB	84	30-150
BZ 198	83	30-150



Project Name:NEW BEDFORD HARBORLab Number:L1005022

Project Number: TO-0010 Report Date: 04/23/10

SAMPLE RESULTS

Lab ID: L1005022-44
Client ID: S-10A-C020-0-0.5
Sample Location: NEW BEDFORD, MA

Matrix: Sediment Analytical Method: 1,8082

Analytical Date: 04/22/10 00:12

Analyst: NS Percent Solids: 99%

Date Collected:	04/07/10 13:45
Date Received:	04/07/10
Field Prep:	Not Specified
Extraction Method:	EPA 3540C
Extraction Date:	04/16/10 11:04
Cleanup Method1:	EPA 3630
Cleanup Date1:	04/19/10
Cleanup Method2:	

Parameter	Result	Qualifier	Units	RDL	Dilution Factor
PCB Congeners (NOAA List) - Mansfield Lab					
CI2-BZ#8	ND		ug/kg	1.32	1
Cl3-BZ#28	3.41		ug/kg	1.32	1
CI4-BZ#44	2.37		ug/kg	1.32	1
CI4-BZ#52	4.32		ug/kg	1.32	1
CI4-BZ#66	2.26		ug/kg	1.32	1
CI5-BZ#101	2.85		ug/kg	1.32	1
CI5-BZ#105	ND		ug/kg	1.32	1
CI6-BZ#138	3.71		ug/kg	1.32	1
CI6-BZ#153	ND		ug/kg	1.32	1

Surrogate	% Recovery	Qualifier	Acceptance Criteria	
DBOB	84		30-150	
BZ 198	83		30-150	

Project Name:NEW BEDFORD HARBORLab Number:L1005022

Project Number: TO-0010 Report Date: 04/23/10

SAMPLE RESULTS

Lab ID: L1005022-46
Client ID: S-10A-C021-0-0.5
Sample Location: NEW BEDFORD, MA

Matrix: Sediment Analytical Method: 1,8082

Analytical Date: 04/22/10 00:53

Analyst: NS Percent Solids: 99%

Date Collected:	04/07/10 14:00
Date Received:	04/07/10
Field Prep:	Not Specified
Extraction Method:	EPA 3540C
Extraction Date:	04/16/10 11:07
Cleanup Method1:	EPA 3630
Cleanup Date1:	04/19/10
Cleanup Method2:	

Result	Qualifier	Units	RDL	Dilution Factor
ab				
6.43		ug/kg	1.32	1
6.68		ug/kg	1.32	1
4.36		ug/kg	1.32	1
4.16		ug/kg	1.32	1
ND		ug/kg	1.32	1
3.24		ug/kg	1.32	1
ND		ug/kg	1.32	1
ND		ug/kg	1.32	1
ND		ug/kg	1.32	1
ND		ug/kg	1.32	1
ND		ug/kg	1.32	1
	6.43 6.68 4.36 4.16 ND 3.24 ND ND ND	6.43 6.68 4.36 4.16 ND 3.24 ND ND ND	6.43 ug/kg 6.68 ug/kg 4.36 ug/kg 4.16 ug/kg ND ug/kg 3.24 ug/kg ND ug/kg	6.43 ug/kg 1.32 6.68 ug/kg 1.32 4.36 ug/kg 1.32 4.16 ug/kg 1.32 ND ug/kg 1.32

Surrogate	% Recovery	Qualifier	Acceptance Criteria	
BZ 198	81		30-150	
DBOB	98		30-150	



Project Name:NEW BEDFORD HARBORLab Number:L1005022

Project Number: TO-0010 Report Date: 04/23/10

SAMPLE RESULTS

Lab ID: L1005022-46
Client ID: S-10A-C021-0-0.5
Sample Location: NEW BEDFORD, MA

Matrix: Sediment Analytical Method: 1,8082

Analytical Date: 04/22/10 00:53

Analyst: NS Percent Solids: 99% Date Collected: 04/07/10 14:00 Date Received: 04/07/10 Field Prep: Not Specified Extraction Method: EPA 3540C **Extraction Date:** 04/16/10 11:07 Cleanup Method1: EPA 3630 Cleanup Date1: 04/19/10 Cleanup Method2: - - - -

Parameter	Result	Qualifier	Units	RDL	Dilution Factor
PCB Congeners (NOAA List) - Mansfield Lab					
Cl2-BZ#8	7.28		ug/kg	1.32	1
Cl3-BZ#28	10.7		ug/kg	1.32	1
Cl4-BZ#44	4.47		ug/kg	1.32	1
CI4-BZ#52	11.6		ug/kg	1.32	1
CI5-BZ#105	1.32		ug/kg	1.32	1
Cl6-BZ#153	1.67		ug/kg	1.32	1
CI7-BZ#170	ND		ug/kg	1.32	1

Surrogate	% Recovery	Qualifier	Acceptance Criteria	
BZ 198	81		30-150	
DBOB	98		30-150	



Project Name: Lab Number: NEW BEDFORD HARBOR L1005022 **Project Number:** Report Date: TO-0010 04/23/10

> **Method Blank Analysis Batch Quality Control**

Analytical Method: 1,8082

Extraction Method: EPA 3510C Analytical Date: 04/17/10 01:19 04/13/10 14:40 **Extraction Date:**

Analyst: NS Cleanup Method1: ----

Cleanup Date1:

Cleanup Method2: ----

Parameter	Result	Qualifier	Ur	nits	RDL
PCB Congeners (NOAA List) -	Mansfield Lab fo	or sample(s):	01	Batch:	WG407917-1
Cl2-BZ#8	ND		u	g/l	0.00100
Cl3-BZ#18	ND		u	g/l	0.00100
Cl3-BZ#28	ND		u	g/l	0.00100
CI4-BZ#44	ND		u	g/l	0.00100
CI4-BZ#52	ND		u	g/l	0.00100
CI4-BZ#66	ND		u	g/l	0.00100
CI5-BZ#101	ND		u	g/l	0.00100
CI5-BZ#105	ND		u	g/l	0.00100
CI5-BZ#118	ND		u	g/l	0.00100
CI6-BZ#128	ND		u	g/l	0.00100
CI6-BZ#138	ND		u	g/l	0.00100
CI7-BZ#170	ND		u	g/l	0.00100
CI7-BZ#180	ND		u	g/l	0.00100
CI7-BZ#187	ND		u	g/l	0.00100
CI8-BZ#195	ND		u	g/l	0.00100
CI9-BZ#206	ND		u	g/l	0.00100
Cl10-BZ#209	ND		u	g/l	0.00100

		Acceptance					
Surrogate	%Recovery	Qualifier	Criteria				
DBOB	93		30-150				
BZ 198	87		30-150				



Project Name: NEW BEDFORD HARBOR Lab Number: L1005022

Project Number: TO-0010 Report Date: 04/23/10

Method Blank Analysis Batch Quality Control

Analytical Method: 1,8082 Extraction Method: EPA 3510C

Analytical Date: 04/17/10 01:19 Extraction Date: 04/13/10 14:40

Cleanup Method1: ----

Cleanup Date1:

Cleanup Method2: ----

Cleanup Date2:

Parameter	Result	Qualifier	Ur	its	RDL	
PCB Congeners (NOAA List)	- Mansfield Lab fo	or sample(s):	01	Batch:	WG407917-1	
CI6-BZ#153	ND		u	g/l	0.00100	
CI7-BZ#184	ND		u	g/l	0.00100	

		Acceptance			
Surrogate	%Recovery	Qualifier	Criteria		
DBOB	93		30-150		
BZ 198	87		30-150		



Analyst:

NS

Project Name: Lab Number: NEW BEDFORD HARBOR L1005022 **Project Number:** Report Date: TO-0010 04/23/10

Method Blank Analysis Batch Quality Control

Analytical Method: 1,8082

Extraction Method: EPA 3540C Analytical Date: 04/19/10 21:06 04/15/10 09:56 **Extraction Date:**

Analyst: NS Cleanup Method1: EPA 3630 04/16/10 Cleanup Date1: Cleanup Method2: ----

Parameter	Result	Qualifier	Units	RDL		
PCB Congeners (NOAA List) - WG408251-1	Mansfield Lab f	for sample(s):	02,04,06,0	08,10,12,14,16,18	3,20,22	Batch:
CI2-BZ#8	ND		ug/kg	1.33		
Cl3-BZ#18	ND		ug/kg	1.33		
Cl3-BZ#28	ND		ug/kg	1.33		
Cl4-BZ#44	ND		ug/kg	1.33		
Cl4-BZ#52	ND		ug/kg	1.33		
Cl4-BZ#66	ND		ug/kg	1.33		
CI5-BZ#101	ND		ug/kg	1.33		
CI5-BZ#105	ND		ug/kg	1.33		
CI5-BZ#118	ND		ug/kg	1.33		
CI6-BZ#128	ND		ug/kg	1.33		
CI6-BZ#138	ND		ug/kg	1.33		
CI7-BZ#170	ND		ug/kg	1.33		
CI7-BZ#180	ND		ug/kg	1.33		
CI7-BZ#187	ND		ug/kg	1.33		
CI8-BZ#195	ND		ug/kg	1.33		
CI9-BZ#206	ND		ug/kg	1.33		
CI10-BZ#209	ND		ug/kg	1.33		

		Acceptance					
Surrogate	%Recovery	Qualifier	Criteria				
-							
DBOB	94		30-150				
BZ 198	118		30-150				



Project Name:NEW BEDFORD HARBORLab Number:L1005022Project Number:TO-0010Report Date:04/23/10

Method Blank Analysis
Batch Quality Control

Analytical Method: 1,8082 Extraction Method: EPA 3540C

 Analytical Date:
 04/19/10 21:06
 Extraction Date:
 04/15/10 09:56

 Analyst:
 NS
 Cleanup Method1:
 EPA 3630

Cleanup Method1: EPA 3630 Cleanup Date1: 04/16/10 Cleanup Method2: ----

Parameter	Result	Qualifier	Units	RDL	
PCB Congeners (NOAA List) - MWG408251-1	Mansfield Lab f	or sample(s):	02,04,06,08	,10,12,14,16,18,20,22	Batch:
Cl6-BZ#153	ND		ug/kg	1.33	

		Acceptance					
Surrogate	%Recovery	Qualifier	Criteria				
DBOB	94		30-150				
BZ 198	118		30-150				



Project Name: Lab Number: NEW BEDFORD HARBOR L1005022 **Project Number:** Report Date: TO-0010 04/23/10

> **Method Blank Analysis Batch Quality Control**

Analytical Method: 1,8082

Extraction Method: EPA 3540C Analytical Date: 04/20/10 23:01 04/16/10 11:04 **Extraction Date:**

Analyst: NS Cleanup Method1: EPA 3630 Cleanup Date1: 04/19/10 Cleanup Method2: ----

Parameter	Result	Qualifier	Units	RDL	
PCB Congeners (NOAA List WG408427-1) - Mansfield Lab fo	or sample(s):	24,26,28,3	0,32,34,37,40,42,44,4	46 Batch:
CI2-BZ#8	ND		ug/kg	1.33	
Cl3-BZ#18	ND		ug/kg	1.33	
Cl3-BZ#28	ND		ug/kg	1.33	
CI4-BZ#44	ND		ug/kg	1.33	
CI4-BZ#52	ND		ug/kg	1.33	
CI4-BZ#66	ND		ug/kg	1.33	
CI5-BZ#101	ND		ug/kg	1.33	
CI5-BZ#105	ND		ug/kg	1.33	
Cl5-BZ#118	ND		ug/kg	1.33	
Cl6-BZ#128	ND		ug/kg	1.33	
Cl6-BZ#138	ND		ug/kg	1.33	
CI7-BZ#170	ND		ug/kg	1.33	
CI7-BZ#180	ND		ug/kg	1.33	
CI7-BZ#187	ND		ug/kg	1.33	
CI8-BZ#195	ND		ug/kg	1.33	
CI9-BZ#206	ND		ug/kg	1.33	
CI10-BZ#209	ND		ug/kg	1.33	

	Acceptan						
Surrogate	%Recovery	Qualifier	Criteria				
•							
DBOB	112		30-150				
BZ 198	99		30-150				



Project Name:NEW BEDFORD HARBORLab Number:L1005022Project Number:TO-0010Report Date:04/23/10

Method Blank Analysis Batch Quality Control

Analytical Method: 1,8082 Extraction Method: EPA 3540C

 Analytical Date:
 04/20/10 23:01
 Extraction Date:
 04/16/10 11:04

 Analyst:
 NS
 Cleanup Method1:
 EPA 3630

Cleanup Method1: EPA 3630 Cleanup Date1: 04/19/10 Cleanup Method2: ----

Parameter	Result	Qualifier	Units	RDL	
PCB Congeners (NOAA List) - M WG408427-1	/lansfield Lab f	or sample(s):	24,26,28,3	0,32,34,37,40,42,44,	46 Batch:
CI6-BZ#153	ND		ug/kg	1.33	

	Acceptance						
Surrogate	%Recovery	Qualifier	Criteria				
DBOB	112		30-150				
BZ 198	99		30-150				



Matrix Spike Analysis Batch Quality Control

Project Name: NEW BEDFORD HARBOR

Project Number: TO-0010

Lab Number: L1005022

Report Date: 04/23/10

Parameter		ative ample	MS Added	MS Found	MS %Recovery	Qual	MSD Found	MSD %Recovery	Qual	Recovery Limits	RPD	Qual	RPD <u>Limit</u> s
	s (NOAA List) - Man Client ID: S-10A-C		Associated	I sample(s):	24,26,28,30,3	2,34,37,	40,42,44,4	6 QC Batch	ID: WO	G408427-4	WG40	8427-5	QC Sample:
Cl2-BZ#8		1.40	3.31	4.78	102		4.50	94		40-140	9		30
Cl3-BZ#18		3.58	3.31	7.94	132		8.46	147	Q	40-140	11		30
Cl3-BZ#28		12.1	3.31	28.6	498	Q	20.1	241	Q	40-140	70	Q	30
Cl4-BZ#44		4.26	3.31	9.95	172	Q	8.01	113		40-140	41	Q	30
Cl4-BZ#52		10.9	3.31	20.6	293	Q	18.0	214	Q	40-140	31	Q	30
CI4-BZ#66		6.90	3.31	14.0	214	Q	10.8	118		40-140	58	Q	30
CI5-BZ#101		9.81	3.31	14.0	126		12.2	72		40-140	54	Q	30
CI5-BZ#105		3.02	3.31	5.60	78		4.67	50		40-140	44	Q	30
CI5-BZ#118		8.10	3.31	13.9	175	Q	11.6	106		40-140	49	Q	30
Cl6-BZ#128		1.56	3.31	4.13	78		4.04	75		40-140	4		30
Cl6-BZ#138		5.92	3.31	10.0	123		8.68	83		40-140	39	Q	30
Cl6-BZ#153		2.24	3.31	3.97	52		3.46	37	Q	40-140	35	Q	30
CI7-BZ#170		ND	3.31	3.61	109		3.39	102		40-140	7		30
CI7-BZ#180		ND	3.31	4.34	131		4.11	124		40-140	5		30
CI7-BZ#187		ND	3.31	4.37	132		3.68	111		40-140	17		30
Cl8-BZ#195		ND	3.31	3.02	91		2.82	85		40-140	7		30
CI9-BZ#206		ND	3.31	2.74	83		3.00	90		40-140	9		30
Cl10-BZ#209		ND	3.31	2.67	81		2.76	83		40-140	3		30

Matrix Spike Analysis Batch Quality Control

Project Name: NEW BEDFORD HARBOR

L1005022

Project Number:

TO-0010

Report Date: 04/23/10

Lab Number:

	Native	MS	MS	MS		MSD	MSD		Recovery			RPD
Parameter	Sample	Added	Found	%Recovery	Qual	Found	%Recovery	Qual	Limits	RPD	Qual	Limits

PCB Congeners (NOAA List) - Mansfield Lab Associated sample(s): 24,26,28,30,32,34,37,40,42,44,46 QC Batch ID: WG408427-4 WG408427-5 QC Sample: L1005022-32 Client ID: S-10A-C015-0-0.5

	MS MSD		Acceptance	
Surrogate	% Recovery Qualifie	r % Recovery Qualifier	Criteria	
BZ 198	96	97	30-150	
DBOB	87	79	30-150	

Lab Control Sample Analysis Batch Quality Control

Project Name: NEW BEDFORD HARBOR

Project Number: TO-0010

Lab Number: L1005022

Report Date: 04/23/10

Parameter	LCS %Recovery	Qual	LCSD %Recovery	Qual	%Recovery Limits	RPD	Qual	RPD Limits
PCB Congeners (NOAA List) - Mansfield Lab	Associated sar	mple(s): 01	Batch: WG4	07917-2	WG407917-3			
CI2-BZ#8	91		84		40-140	7		30
Cl3-BZ#18	75		82		40-140	8		30
Cl3-BZ#28	84		92		40-140	9		30
Cl4-BZ#44	80		85		40-140	6		30
Cl4-BZ#52	78		83		40-140	6		30
Cl4-BZ#66	86		92		40-140	7		30
CI5-BZ#101	78		85		40-140	9		30
CI5-BZ#105	90		97		40-140	8		30
CI5-BZ#118	88		97		40-140	10		30
Cl6-BZ#128	85		91		40-140	6		30
Cl6-BZ#138	87		93		40-140	6		30
CI7-BZ#170	80		85		40-140	6		30
CI7-BZ#180	82		87		40-140	6		30
CI7-BZ#187	79		84		40-140	6		30
CI8-BZ#195	76		88		40-140	15		30
Cl9-BZ#206	82		87		40-140	6		30
Cl10-BZ#209	73		77		40-140	5		30

Lab Control Sample Analysis

Batch Quality Control

Lab Number: L1005022

Report Date: 04/23/10

Project Name: NEW BEDFORD HARBOR

Project Number: TO-0010

LCS LCSD %Recovery

Parameter %Recovery Qual %Recovery Qual Limits RPD Qual RPD Limits

PCB Congeners (NOAA List) - Mansfield Lab Associated sample(s): 01 Batch: WG407917-2 WG407917-3

Surrogate	LCS %Recovery	Qual	LCSD %Recovery	Qual	Acceptance Criteria	
DBOB	92		97		30-150	

PCB Congeners (NOAA List) - Mansfield Lab Associated sample(s): 01 Batch: WG407917-2 WG407917-3

Cl6-BZ#153 76 68 40-140 12 30

Surrogate	LCS %Recovery	Qual	LCSD %Recovery	Qual	Acceptance Criteria
DBOB	92		97		30-150

Lab Control Sample Analysis Batch Quality Control

Project Name: NEW BEDFORD HARBOR

Project Number: TO-0010

Lab Number: L1005022

Report Date: 04/23/10

Parameter	LCS %Recovery	Qual	LCSD %Recovery	% Qual	Recovery Limits	RPD	Qual	RPD Limits
PCB Congeners (NOAA List) - Mansfield Lab	Associated sa	mple(s):	02,04,06,08,10,12	14,16,18,20,22	2 Batch:	WG408251-2	WG408251	-3
CI2-BZ#8	87		80		40-140	8		30
Cl3-BZ#18	88		77		40-140	13		30
Cl3-BZ#28	88		86		40-140	2		30
Cl4-BZ#44	88		84		40-140	5		30
Cl4-BZ#52	102		91		40-140	11		30
Cl4-BZ#66	92		89		40-140	3		30
CI5-BZ#101	88		85		40-140	3		30
CI5-BZ#105	93		88		40-140	6		30
CI5-BZ#118	97		94		40-140	3		30
Cl6-BZ#128	98		92		40-140	6		30
Cl6-BZ#138	90		90		40-140	0		30
Cl7-BZ#170	92		87		40-140	6		30
CI7-BZ#187	95		88		40-140	8		30
CI8-BZ#195	88		81		40-140	8		30
CI9-BZ#206	101		95		40-140	6		30
Cl10-BZ#209	92		87		40-140	6		30

Lab Control Sample Analysis Batch Quality Control

NEW BEDFORD HARBOR

Project Number: TO-0010

Project Name:

Lab Number:

L1005022

Report Date:

04/23/10

Parameter	LCS %Recovery Qu	LCSD ual %Recover		Recovery Limits	RPD	Qual	RPD Limits
PCB Congeners (NOAA List) - Mansfield Lab	Associated sample	(s): 02,04,06,08,10,	12,14,16,18,20,22	2 Batch:	WG408251-2	WG408251-3	3
DBOB	9	9	90		30-150		
BZ 198		24	106		30-150		

PCB Congeners (NOAA List) - Mansfield La	Associated sample(s):	02,04,06,08,10,12,14,16,18,20	,22 Batch:	WG408251-2 \	WG408251-3
CI6-BZ#153	105	88	40-140	18	30
CI7-BZ#180	114	99	40-140	14	30

Surrogate	LCS %Recovery	LCSD Qual %Recovery	Acceptance Qual Criteria	
DBOB	99	90	30-150	
BZ 198	124	106	30-150	

L1005022

04/23/10

Lab Number:

Lab Control Sample Analysis Batch Quality Control

Project Name: NEW BEDFORD HARBOR

Project Number: TO-0010 Report Date:

arameter	LCS %Recovery	Qual	LCSD %Recovery		ecovery imits	RPD	Qual	RPD Limits
PCB Congeners (NOAA List) - Mansfield Lab	Associated sa	mple(s):	24,26,28,30,32,34	,37,40,42,44,46	Batch:	WG408427-2	WG408427-3	3
CI2-BZ#8	79		79		40-140	0		30
Cl3-BZ#18	87		79	4	40-140	10		30
Cl3-BZ#28	96		94	4	40-140	2		30
Cl4-BZ#44	94		91	4	40-140	3		30
Cl4-BZ#52	94		94	4	40-140	0		30
Cl4-BZ#66	106		101	4	40-140	5		30
Cl5-BZ#101	96		94	4	40-140	2		30
Cl5-BZ#105	102		100	4	40-140	2		30
Cl5-BZ#118	107		106	4	40-140	1		30
Cl6-BZ#128	101		99	4	40-140	2		30
Cl6-BZ#138	102		100	4	40-140	2		30
CI7-BZ#170	92		89	4	40-140	3		30
CI7-BZ#180	102		104	4	40-140	2		30
CI7-BZ#187	95		93	4	40-140	2		30
Cl8-BZ#195	80		79	4	40-140	1		30
Cl9-BZ#206	89		88	4	40-140	1		30
CI10-BZ#209	81		80	4	10-140	1		30

Lab Control Sample Analysis Batch Quality Control

NEW BEDFORD HARBOR

Lab Number: L1

L1005022

Report Date:

04/23/10

Parameter	LCS %Recovery	Qual	LCSD %Recovery	9 Qual	6Recovery Limits	RPD	Qual	RPD Limits
PCB Congeners (NOAA List) - Mansfield Lab	Associated sam	ple(s):	24,26,28,30,32,34,3	7,40,42,44,4	6 Batch:	WG408427-2	WG408427-3	3
DDOD		100		20		20.450		
DBOB		106		96		30-150		
BZ 198		90		39		30-150		

PCB Congeners (NOAA List) - Mansfield Lab	Associated sample(s):	24,26,28,30,32,34,37,40,42,44,46	Batch: WG	9408427-2 V	VG408427-3
CI6-BZ#153	101	97	40-140	4	30

Surrogate	LCS %Recovery	LCSD Qual %Recovery	Acceptance Qual Criteria	
DBOB	106	96	30-150	
BZ 198	90	89	30-150	

Project Name:

Project Number: TO-0010

INORGANICS & MISCELLANEOUS



Project Name:NEW BEDFORD HARBORLab Number:L1005022Project Number:TO-0010Report Date:04/23/10

SAMPLE RESULTS

 Lab ID:
 L1005022-02
 Date Collected:
 04/07/10 08:50

 Client ID:
 S-10A-C001-0-0.5
 Date Received:
 04/07/10

 Sample Location:
 NEW BEDFORD, MA
 Field Prep:
 Not Specified

Parameter	Result	Qualifier	Units	RDL	Dilution Factor	Date Prepared	Date Analyzed	Analytical Method	Analyst
General Chemistry - Mar	nsfield Lab								
Solids, Total	99.6		%	0.100	1	-	04/12/10 13:40	30,2540G	KB
Solids, Total (Pre-Dried)	85.5		%	0.100	1	-	04/09/10 16:23	30,2540G	KB



Project Name: NEW BEDFORD HARBOR

Lab Number: L1005022

Project Number: TO 2010

Project Number: TO-0010 Report Date: 04/23/10

SAMPLE RESULTS

 Lab ID:
 L1005022-04
 Date Collected:
 04/07/10 09:05

 Client ID:
 S-10A-C002-0-0.5
 Date Received:
 04/07/10

 Sample Location:
 NEW BEDFORD, MA
 Field Prep:
 Not Specified

Parameter	Result	Qualifier	Units	RDL	Dilution Factor	Date Prepared	Date Analyzed	Analytical Method	Analyst
General Chemistry - Mar	nsfield Lab								
Solids, Total	99.4		%	0.100	1	-	04/12/10 13:40	30,2540G	KB
Solids, Total (Pre-Dried)	80.0		%	0.100	1	-	04/09/10 16:23	30,2540G	KB



Project Name: NEW BEDFORD HARBOR Lab Number: L1005022

Project Number: TO-0010 Report Date: 04/23/10

SAMPLE RESULTS

 Lab ID:
 L1005022-06
 Date Collected:
 04/07/10 09:20

 Client ID:
 S-10A-C003-0-0.5
 Date Received:
 04/07/10

 Sample Location:
 NEW BEDFORD, MA
 Field Prep:
 Not Specified

Parameter	Result	Qualifier	Units	RDL	Dilution Factor	Date Prepared	Date Analyzed	Analytical Method	Analyst
General Chemistry - Ma	nsfield Lab								
Solids, Total	98.9		%	0.100	1	-	04/12/10 13:40	30,2540G	KB
Solids, Total (Pre-Dried)	59.2		%	0.100	1	-	04/09/10 16:23	30,2540G	KB



Project Name:NEW BEDFORD HARBORLab Number:L1005022Project Number:TO-0010Report Date:04/23/10

SAMPLE RESULTS

 Lab ID:
 L1005022-08
 Date Collected:
 04/07/10 09:30

 Client ID:
 S-10A-C004-0-0.5
 Date Received:
 04/07/10

 Sample Location:
 NEW BEDFORD, MA
 Field Prep:
 Not Specified

Parameter	Result	Qualifier	Units	RDL	Dilution Factor	Date Prepared	Date Analyzed	Analytical Method	Analyst
General Chemistry - Mai	nsfield Lab								
Solids, Total	98.5		%	0.100	1	-	04/12/10 13:40	30,2540G	KB
Solids, Total (Pre-Dried)	53.3		%	0.100	1	-	04/09/10 16:23	30,2540G	KB



Project Name:NEW BEDFORD HARBORLab Number:L1005022Project Number:TO-0010Report Date:04/23/10

SAMPLE RESULTS

 Lab ID:
 L1005022-10
 Date Collected:
 04/07/10 09:45

 Client ID:
 S-10A-C005-0-0.5
 Date Received:
 04/07/10

 Sample Location:
 NEW BEDFORD, MA
 Field Prep:
 Not Specified

Parameter	Result	Qualifier	Units	RDL	Dilution Factor	Date Prepared	Date Analyzed	Analytical Method	Analyst
General Chemistry - Ma	nsfield Lab								
Solids, Total	99.0		%	0.100	1	-	04/12/10 13:40	30,2540G	KB
Solids, Total (Pre-Dried)	78.9		%	0.100	1	-	04/09/10 16:23	30,2540G	KB



Project Name:NEW BEDFORD HARBORLab Number:L1005022Project Number:TO-0010Report Date:04/23/10

Report Date. 04/23/1

SAMPLE RESULTS

 Lab ID:
 L1005022-12
 Date Collected:
 04/07/10 10:05

 Client ID:
 S-10A-C006-0-0.5
 Date Received:
 04/07/10

 Sample Location:
 NEW BEDFORD, MA
 Field Prep:
 Not Specified

Parameter	Result	Qualifier	Units	RDL	Dilution Factor	Date Prepared	Date Analyzed	Analytical Method	Analyst
General Chemistry - Mai	nsfield Lab								
Solids, Total	99.5		%	0.100	1	-	04/12/10 13:40	30,2540G	KB
Solids, Total (Pre-Dried)	62.9		%	0.100	1	-	04/09/10 16:23	30,2540G	KB



Project Name: NEW BEDFORD HARBOR Lab Number: L1005022

Project Number: TO-0010 Report Date: 04/23/10

SAMPLE RESULTS

 Lab ID:
 L1005022-14
 Date Collected:
 04/07/10 10:25

 Client ID:
 S-10A-C007-0-0.5
 Date Received:
 04/07/10

 Sample Location:
 NEW BEDFORD, MA
 Field Prep:
 Not Specified

Parameter	Result	Qualifier	Units	RDL	Dilution Factor	Date Prepared	Date Analyzed	Analytical Method	Analyst
General Chemistry - Ma	nsfield Lab								
Solids, Total	99.8		%	0.100	1	-	04/12/10 13:40	30,2540G	KB
Solids, Total (Pre-Dried)	82.6		%	0.100	1	-	04/09/10 16:23	30,2540G	KB



Project Name: NEW BEDFORD HARBOR Lab Number: L1005022

Project Number: TO-0010 Report Date: 04/23/10

SAMPLE RESULTS

 Lab ID:
 L1005022-16
 Date Collected:
 04/07/10 10:50

 Client ID:
 S-10A-C008-0-0.5
 Date Received:
 04/07/10

 Sample Location:
 NEW BEDFORD, MA
 Field Prep:
 Not Specified

Parameter	Result	Qualifier	Units	RDL	Dilution Factor	Date Prepared	Date Analyzed	Analytical Method	Analyst
General Chemistry - Mar	nsfield Lab								
Solids, Total	98.8		%	0.100	1	-	04/12/10 13:40	30,2540G	KB
Solids, Total (Pre-Dried)	65.5		%	0.100	1	-	04/09/10 16:23	30,2540G	KB



Project Name: Lab Number: NEW BEDFORD HARBOR L1005022

Report Date: Project Number: TO-0010 04/23/10

SAMPLE RESULTS

Lab ID: Date Collected: 04/07/10 11:10 L1005022-18 S-10A-C009-0-0.5 Client ID: Date Received: 04/07/10 NEW BEDFORD, MA Field Prep: Not Specified Sample Location:

Parameter	Result	Qualifier	Units	RDL	Dilution Factor	Date Prepared	Date Analyzed	Analytical Method	Analyst
General Chemistry - Ma	nsfield Lab								
Solids, Total	99.8		%	0.100	1	-	04/12/10 13:40	30,2540G	KB
Solids, Total (Pre-Dried)	73.2		%	0.100	1	-	04/09/10 16:23	30,2540G	KB



Project Name: NEW BEDFORD HARBOR

Lab Number: L1005022

Project Number: TO 2010

Project Number: TO-0010 Report Date: 04/23/10

SAMPLE RESULTS

 Lab ID:
 L1005022-20
 Date Collected:
 04/07/10 10:40

 Client ID:
 S-10A-C007-0-0.5REP
 Date Received:
 04/07/10

 Sample Location:
 NEW BEDFORD, MA
 Field Prep:
 Not Specified

Parameter	Result	Qualifier	Units	RDL	Dilution Factor	Date Prepared	Date Analyzed	Analytical Method	Analyst
General Chemistry - Mar	nsfield Lab								
Solids, Total	99.6		%	0.100	1	-	04/12/10 13:40	30,2540G	KB
Solids, Total (Pre-Dried)	78.5		%	0.100	1	-	04/09/10 16:23	30,2540G	KB



Project Name:NEW BEDFORD HARBORLab Number:L1005022Project Number:TO-0010Report Date:04/23/10

SAMPLE RESULTS

 Lab ID:
 L1005022-22
 Date Collected:
 04/07/10 11:25

 Client ID:
 S-10A-C010-0-0.5
 Date Received:
 04/07/10

 Sample Location:
 NEW BEDFORD, MA
 Field Prep:
 Not Specified

Parameter	Result	Qualifier	Units	RDL	Dilution Factor	Date Prepared	Date Analyzed	Analytical Method	Analyst
General Chemistry - Mar	nsfield Lab								
Solids, Total	99.2		%	0.100	1	-	04/12/10 14:05	30,2540G	KB
Solids, Total (Pre-Dried)	64.2		%	0.100	1	-	04/09/10 16:25	30,2540G	KB



Project Name:NEW BEDFORD HARBORLab Number:L1005022Project Number:TO-0010Report Date:04/23/10

SAMPLE RESULTS

 Lab ID:
 L1005022-24
 Date Collected:
 04/07/10 11:35

 Client ID:
 S-10A-C011-0-0.5
 Date Received:
 04/07/10

 Sample Location:
 NEW BEDFORD, MA
 Field Prep:
 Not Specified

Parameter	Result	Qualifier	Units	RDL	Dilution Factor	Date Prepared	Date Analyzed	Analytical Method	Analyst
General Chemistry - Mar	nsfield Lab								
Solids, Total	97.4		%	0.100	1	-	04/12/10 14:05	30,2540G	KB
Solids, Total (Pre-Dried)	41.8		%	0.100	1	-	04/09/10 16:25	30,2540G	KB



Project Name:NEW BEDFORD HARBORLab Number:L1005022Project Number:TO-0010Report Date:04/23/10

SAMPLE RESULTS

 Lab ID:
 L1005022-26
 Date Collected:
 04/07/10 11:50

 Client ID:
 S-10A-C012-0-0.5
 Date Received:
 04/07/10

 Sample Location:
 NEW BEDFORD, MA
 Field Prep:
 Not Specified

Parameter	Result	Qualifier	Units	RDL	Dilution Factor	Date Prepared	Date Analyzed	Analytical Method	Analyst
General Chemistry - Mar	nsfield Lab								
Solids, Total	98.3		%	0.100	1	-	04/12/10 14:05	30,2540G	KB
Solids, Total (Pre-Dried)	48.0		%	0.100	1	-	04/09/10 16:25	30,2540G	KB



Project Name:NEW BEDFORD HARBORLab Number:L1005022Project Number:TO-0010Report Date:04/23/10

SAMPLE RESULTS

 Lab ID:
 L1005022-28
 Date Collected:
 04/07/10 12:00

 Client ID:
 S-10A-C013-0-0.5
 Date Received:
 04/07/10

 Sample Location:
 NEW BEDFORD, MA
 Field Prep:
 Not Specified

Parameter	Result	Qualifier	Units	RDL	Dilution Factor	Date Prepared	Date Analyzed	Analytical Method	Analyst
General Chemistry - Mai	nsfield Lab								
Solids, Total	99.6		%	0.100	1	-	04/12/10 14:05	30,2540G	KB
Solids, Total (Pre-Dried)	75.2		%	0.100	1	-	04/09/10 16:25	30,2540G	KB



Project Name:NEW BEDFORD HARBORLab Number:L1005022Project Number:TO-0010Report Date:04/23/10

SAMPLE RESULTS

 Lab ID:
 L1005022-30
 Date Collected:
 04/07/10 12:15

 Client ID:
 S-10A-C014-0-0.5
 Date Received:
 04/07/10

 Sample Location:
 NEW BEDFORD, MA
 Field Prep:
 Not Specified

Parameter	Result	Qualifier	Units	RDL	Dilution Factor	Date Prepared	Date Analyzed	Analytical Method	Analyst
General Chemistry - Ma	nsfield Lab								
Solids, Total	98.8		%	0.100	1	-	04/12/10 14:05	30,2540G	KB
Solids, Total (Pre-Dried)	51.7		%	0.100	1	-	04/09/10 16:25	30,2540G	KB



Project Name:NEW BEDFORD HARBORLab Number:L1005022Project Number:TO-0010Report Date:04/23/10

SAMPLE RESULTS

 Lab ID:
 L1005022-32
 Date Collected:
 04/07/10 12:55

 Client ID:
 S-10A-C015-0-0.5
 Date Received:
 04/07/10

 Sample Location:
 NEW BEDFORD, MA
 Field Prep:
 Not Specified

Parameter	Result	Qualifier	Units	RDL	Dilution Factor	Date Prepared	Date Analyzed	Analytical Method	Analyst
General Chemistry - Mar	nsfield Lab								
Solids, Total	99.3		%	0.100	1	-	04/12/10 14:05	30,2540G	KB
Solids, Total (Pre-Dried)	77.0		%	0.100	1	-	04/09/10 16:25	30,2540G	KB



Project Name:NEW BEDFORD HARBORLab Number:L1005022Project Number:TO-0010Report Date:04/23/10

SAMPLE RESULTS

 Lab ID:
 L1005022-34
 Date Collected:
 04/07/10 13:05

 Client ID:
 S-10A-C016-0-0.5
 Date Received:
 04/07/10

 Sample Location:
 NEW BEDFORD, MA
 Field Prep:
 Not Specified

Parameter	Result	Qualifier	Units	RDL	Dilution Factor	Date Prepared	Date Analyzed	Analytical Method	Analyst
General Chemistry - Mai	nsfield Lab								
Solids, Total	99.8		%	0.100	1	-	04/12/10 14:05	30,2540G	KB
Solids, Total (Pre-Dried)	84.0		%	0.100	1	-	04/09/10 16:25	30,2540G	KB



Project Name:NEW BEDFORD HARBORLab Number:L1005022Project Number:TO-0010Report Date:04/23/10

SAMPLE RESULTS

 Lab ID:
 L1005022-37
 Date Collected:
 04/07/10 13:15

 Client ID:
 S-10A-C017-0-0.5
 Date Received:
 04/07/10

 Sample Location:
 NEW BEDFORD, MA
 Field Prep:
 Not Specified

Parameter	Result	Qualifier	Units	RDL	Dilution Factor	Date Prepared	Date Analyzed	Analytical Method	Analyst
General Chemistry - Ma	nsfield Lab								
Solids, Total	98.4		%	0.100	1	-	04/12/10 14:05	30,2540G	KB
Solids, Total (Pre-Dried)	74.3		%	0.100	1	-	04/09/10 16:25	30,2540G	KB



Project Name: Lab Number: NEW BEDFORD HARBOR L1005022

Report Date: Project Number: TO-0010 04/23/10

SAMPLE RESULTS

Lab ID: Date Collected: 04/07/10 13:25 L1005022-40 S-10A-C018-0-0.5 Client ID: Date Received: 04/07/10 NEW BEDFORD, MA Field Prep: Not Specified Sample Location:

Parameter	Result	Qualifier	Units	RDL	Dilution Factor	Date Prepared	Date Analyzed	Analytical Method	Analyst
General Chemistry - Mar	nsfield Lab								
Solids, Total	99.0		%	0.100	1	-	04/12/10 14:05	30,2540G	KB
Solids, Total (Pre-Dried)	67.7		%	0.100	1	-	04/09/10 16:25	30,2540G	KB



Project Name:NEW BEDFORD HARBORLab Number:L1005022Project Number:TO-0010Report Date:04/23/10

SAMPLE RESULTS

 Lab ID:
 L1005022-42
 Date Collected:
 04/07/10 13:35

 Client ID:
 S-10A-C019-0-0.5
 Date Received:
 04/07/10

 Sample Location:
 NEW BEDFORD, MA
 Field Prep:
 Not Specified

Parameter	Result	Qualifier	Units	RDL	Dilution Factor	Date Prepared	Date Analyzed	Analytical Method	Analyst
General Chemistry - Mar	nsfield Lab								
Solids, Total	98.7		%	0.100	1	-	04/12/10 14:05	30,2540G	KB
Solids, Total (Pre-Dried)	43.7		%	0.100	1	-	04/09/10 16:25	30,2540G	KB



Project Name:NEW BEDFORD HARBORLab Number:L1005022Project Number:TO-0010Report Date:04/23/10

SAMPLE RESULTS

 Lab ID:
 L1005022-44
 Date Collected:
 04/07/10 13:45

 Client ID:
 S-10A-C020-0-0.5
 Date Received:
 04/07/10

 Sample Location:
 NEW BEDFORD, MA
 Field Prep:
 Not Specified

Parameter	Result	Qualifier	Units	RDL	Dilution Factor	Date Prepared	Date Analyzed	Analytical Method	Analyst
General Chemistry - Ma	nsfield Lab								
Solids, Total	99.4		%	0.100	1	-	04/12/10 14:05	30,2540G	KB
Solids, Total (Pre-Dried)	78.7		%	0.100	1	-	04/09/10 16:25	30,2540G	KB



Project Name: NEW BEDFORD HARBOR

Lab Number: L1005022

Project Number: TO 2010

Project Number: TO-0010 Report Date: 04/23/10

SAMPLE RESULTS

 Lab ID:
 L1005022-46
 Date Collected:
 04/07/10 14:00

 Client ID:
 S-10A-C021-0-0.5
 Date Received:
 04/07/10

 Sample Location:
 NEW BEDFORD, MA
 Field Prep:
 Not Specified

Parameter	Result	Qualifier	Units	RDL	Dilution Factor	Date Prepared	Date Analyzed	Analytical Method	Analyst
General Chemistry - Mar	nsfield Lab								
Solids, Total	99.2		%	0.100	1	-	04/12/10 14:05	30,2540G	KB
Solids, Total (Pre-Dried)	69.1		%	0.100	1	-	04/09/10 16:25	30,2540G	KB



Lab Duplicate Analysis Batch Quality Control

Project Name: NEW BEDFORD HARBOR Batch Quality

Lab Number: L1005022 **Report Date**: 04/23/10

Parameter		Native Sample	Duplicate Sample	Units	RPD	Qual	RPD Limits
General Chemistry - Mansfield Lab S-10A-C002-0-0.5	Associated sample(s):	02,04,06,08,10,12,14,	16,18,20 QC Batch ID:	WG407493-1	QC Sai	mple: L100	5022-04 Client ID:
Solids, Total (Pre-Dried)		80	79.8	%	0		20
General Chemistry - Mansfield Lab Client ID: S-10A-C010-0-0.5	Associated sample(s):	22,24,26,28,30,32,34,	37,40,42,44,46 QC Ba	tch ID: WG40	7495-1 C	QC Sample:	L1005022-22
Solids, Total (Pre-Dried)		64.2	63.3	%	1		20
General Chemistry - Mansfield Lab S-10A-C002-0-0.5	Associated sample(s):	02,04,06,08,10,12,14,	16,18,20 QC Batch ID:	WG407731-1	QC Sai	mple: L100	5022-04 Client ID:
Solids, Total		99.4	99.6	%	0		20
General Chemistry - Mansfield Lab Client ID: S-10A-C010-0-0.5	Associated sample(s):	22,24,26,28,30,32,34,	37,40,42,44,46 QC Ba	tch ID: WG40	7737-1 (QC Sample:	L1005022-22
Solids, Total		99.2	99.5	%	0		20

June 2010

Project Number: TO-0010

Project Name:NEW BEDFORD HARBORLab Number:L1005022Project Number:TO-0010Report Date:04/23/10

Sample Receipt and Container Information

Were project specific reporting limits specified?

Reagent H2O Preserved Vials Frozen on: NA

Cooler Information Custody Seal

Cooler

A Absent B Absent

Container Info	ormation			Temp			
Container ID	Container Type	Cooler	рН	deg C	Pres	Seal	Analysis
L1005022-01A	Amber 1000ml unpreserved	В	N/A	4.1	Υ	Absent	A2-PCBCONG-8082-NOAA()
L1005022-01B	Amber 1000ml unpreserved	В	N/A	4.1	Υ	Absent	A2-PCBCONG-8082-NOAA()
L1005022-02A	Glass 250ml unpreserved	Α	N/A	2.7	Υ	Absent	A2-PCBCONG-8082- NOAA(),A2-TS(7),A2-TS- PREDRIED(7)
L1005022-03A	Glass 250ml unpreserved	Α	N/A	2.7	Υ	Absent	HOLD(14)
L1005022-04A	Glass 250ml unpreserved	А	N/A	2.7	Υ	Absent	A2-PCBCONG-8082- NOAA(),A2-TS(7),A2-TS- PREDRIED(7)
L1005022-05A	Glass 250ml unpreserved	Α	N/A	2.7	Υ	Absent	HOLD(14)
L1005022-06A	Glass 250ml unpreserved	А	N/A	2.7	Υ	Absent	A2-PCBCONG-8082- NOAA(),A2-TS(7),A2-TS- PREDRIED(7)
L1005022-07A	Glass 250ml unpreserved	Α	N/A	2.7	Υ	Absent	HOLD(14)
L1005022-08A	Glass 250ml unpreserved	А	N/A	2.7	Y	Absent	A2-PCBCONG-8082- NOAA(),A2-TS(7),A2-TS- PREDRIED(7)
L1005022-09A	Glass 250ml unpreserved	Α	N/A	2.7	Υ	Absent	HOLD(14)
L1005022-10A	Glass 250ml unpreserved	А	N/A	2.7	Υ	Absent	A2-PCBCONG-8082- NOAA(),A2-TS(7),A2-TS- PREDRIED(7)
L1005022-11A	Glass 250ml unpreserved	Α	N/A	2.7	Υ	Absent	HOLD(14)
L1005022-12A	Glass 250ml unpreserved	А	N/A	2.7	Υ	Absent	A2-PCBCONG-8082- NOAA(),A2-TS(7),A2-TS- PREDRIED(7)
L1005022-13A	Glass 250ml unpreserved	Α	N/A	2.7	Υ	Absent	HOLD(14)
L1005022-14A	Glass 250ml unpreserved	А	N/A	2.7	Υ	Absent	A2-PCBCONG-8082- NOAA(),A2-TS(7),A2-TS- PREDRIED(7)
L1005022-15A	Glass 250ml unpreserved	Α	N/A	2.7	Υ	Absent	HOLD(14)
L1005022-16A	Glass 250ml unpreserved	Α	N/A	2.7	Y	Absent	A2-PCBCONG-8082- NOAA(),A2-TS(7),A2-TS- PREDRIED(7)
L1005022-17A	Glass 250ml unpreserved	Α	N/A	2.7	Υ	Absent	HOLD(14)



Project Name: NEW BEDFORD HARBOR

Project Number: TO-0010

Lab Number: L1005022 **Report Date:** 04/23/10

Container Info	ormation			Temp			
Container ID	Container Type	Cooler	рН	•	Pres	Seal	Analysis
L1005022-18A	Glass 250ml unpreserved	А	N/A	2.7	Y	Absent	A2-PCBCONG-8082- NOAA(),A2-TS(7),A2-TS- PREDRIED(7)
L1005022-19A	Glass 250ml unpreserved	Α	N/A	2.7	Υ	Absent	HOLD(14)
L1005022-20A	Glass 250ml unpreserved	А	N/A	2.7	Y	Absent	A2-PCBCONG-8082- NOAA(),A2-TS(7),A2-TS- PREDRIED(7)
L1005022-21A	Glass 250ml unpreserved	Α	N/A	2.7	Υ	Absent	HOLD(14)
L1005022-22A	Glass 250ml unpreserved	Α	N/A	2.7	Υ	Absent	A2-PCBCONG-8082- NOAA(),A2-TS(7),A2-TS- PREDRIED(7)
L1005022-23A	Glass 250ml unpreserved	Α	N/A	2.7	Υ	Absent	HOLD(14)
L1005022-24A	Glass 250ml unpreserved	А	N/A	2.7	Υ	Absent	A2-PCBCONG-8082- NOAA(),A2-TS(7),A2-TS- PREDRIED(7)
L1005022-25A	Glass 250ml unpreserved	Α	N/A	2.7	Υ	Absent	HOLD(14)
L1005022-26A	Glass 250ml unpreserved	В	N/A	4.1	Υ	Absent	A2-PCBCONG-8082- NOAA(),A2-TS(7),A2-TS- PREDRIED(7)
L1005022-27A	Glass 250ml unpreserved	В	N/A	4.1	Υ	Absent	HOLD(14)
L1005022-28A	Glass 250ml unpreserved	В	N/A	4.1	Υ	Absent	A2-PCBCONG-8082- NOAA(),A2-TS(7),A2-TS- PREDRIED(7)
L1005022-29A	Glass 250ml unpreserved	В	N/A	4.1	Υ	Absent	HOLD(14)
L1005022-30A	Glass 250ml unpreserved	В	N/A	4.1	Υ	Absent	A2-PCBCONG-8082- NOAA(),A2-TS(7),A2-TS- PREDRIED(7)
L1005022-31A	Glass 250ml unpreserved	Α	N/A	2.7	Υ	Absent	HOLD(14)
L1005022-32A	Glass 250ml unpreserved	В	N/A	4.1	Y	Absent	A2-PCBCONG-8082- NOAA(),A2-TS(7),A2- MS/MSD(),A2-TS-PREDRIED(7)
L1005022-32B	Glass 250ml unpreserved	В	N/A	4.1	Y	Absent	A2-PCBCONG-8082- NOAA(),A2-TS(7),A2- MS/MSD(),A2-TS-PREDRIED(7)
L1005022-33A	Glass 250ml unpreserved	В	N/A	4.5	Υ	Absent	HOLD(14)
L1005022-34A	Glass 250ml unpreserved	В	N/A	4.1	Y	Absent	A2-PCBCONG-8082- NOAA(),A2-TS(7),A2-TS- PREDRIED(7)
L1005022-35A	Glass 250ml unpreserved	В	N/A	4.1	Υ	Absent	HOLD(14)
L1005022-36A	Glass 250ml unpreserved	Α	N/A	2.7	Υ	Absent	-
L1005022-37A	Glass 250ml unpreserved	В	N/A	4.1	Y	Absent	A2-PCBCONG-8082- NOAA(),A2-TS(7),A2- MS/MSD(),A2-TS-PREDRIED(7)
L1005022-37B	Glass 250ml unpreserved	В	N/A	4.1	Υ	Absent	A2-PCBCONG-8082- NOAA(),A2-TS(7),A2- MS/MSD(),A2-TS-PREDRIED(7)
L1005022-38A	Glass 250ml unpreserved	В	N/A	4.1	Υ	Absent	HOLD(14)
L1005022-39A	Glass 250ml unpreserved	В	N/A	4.1	Υ	Absent	-

Project Name: NEW BEDFORD HARBOR **Lab Number:** L1005022

Project Number: TO-0010 Report Date: 04/23/10

Container Info	rmation			Temp			
Container ID	Container Type	Cooler	рН	deg C	Pres	Seal	Analysis
L1005022-40A	Glass 250ml unpreserved	В	N/A	4.1	Y	Absent	A2-PCBCONG-8082- NOAA(),A2-TS(7),A2-TS- PREDRIED(7)
L1005022-41A	Glass 250ml unpreserved	В	N/A	4.1	Υ	Absent	HOLD(14)
L1005022-42A	Glass 250ml unpreserved	Α	N/A	2.7	Y	Absent	A2-PCBCONG-8082- NOAA(),A2-TS(7),A2-TS- PREDRIED(7)
L1005022-43A	Glass 250ml unpreserved	Α	N/A	2.7	Υ	Absent	HOLD(14)
L1005022-44A	Glass 250ml unpreserved	Α	N/A	2.7	Y	Absent	A2-PCBCONG-8082- NOAA(),A2-TS(7),A2-TS- PREDRIED(7)
L1005022-45A	Glass 250ml unpreserved	Α	N/A	2.7	Υ	Absent	HOLD(14)
L1005022-46A	Glass 250ml unpreserved	В	N/A	4.1	Υ	Absent	A2-PCBCONG-8082- NOAA(),A2-TS(7),A2-TS- PREDRIED(7)
L1005022-47A	Glass 250ml unpreserved	Α	N/A	2.7	Υ	Absent	HOLD(14)



Project Name:NEW BEDFORD HARBORLab Number:L1005022Project Number:TO-0010Report Date:04/23/10

GLOSSARY

Acronyms

EPA - Environmental Protection Agency.

 Laboratory Control Sample: A sample matrix, free from the analytes of interest, spiked with verified known amounts of analytes or a material containing known and verified amounts of analytes.

LCSD - Laboratory Control Sample Duplicate: Refer to LCS.

MS Matrix Spike Sample: A sample prepared by adding a known mass of target analyte to a specified amount of matrix sample for which an independent estimate of target analyte concentration is available.

MSD - Matrix Spike Sample Duplicate: Refer to MS.

NA · Not Applicable.

NC Not Calculated: Term is utilized when one or more of the results utilized in the calculation are non-detect at the parameter's reporting unit.

NI · Not Ignitable.

RDL Reported Detection Limit: The value at which an instrument can accurately measure an analyte at a specific concentration. The RDL includes any adjustments from dilutions, concentrations or moisture content, where applicable.

RPD Relative Percent Difference: The results from matrix and/or matrix spike duplicates are primarily designed to assess the precision of analytical results in a given matrix and are expressed as relative percent difference (RPD). Values which are less than five times the reporting limit for any individual parameter are evaluated by utilizing the absolute difference between the values; although the RPD value will be provided in the report.

Terms

Analytical Method: Both the document from which the method originates and the analytical reference method. (Example: EPA 8260B is shown as 1,8260B.) The codes for the reference method documents are provided in the References section of the Addendum.

Data Qualifiers

- A Spectra identified as "Aldol Condensation Product".
- The analyte was detected above the reporting limit in the associated method blank. Flag only applies to associated field samples that have detectable concentrations of the analyte at less than five times (5x) the concentration found in the blank. For MCP-related projects, flag only applies to associated field samples that have detectable concentrations of the analyte at less than ten times (10x) the concentration found in the blank. For DOD-related projects, flag only applies to associated field samples that have detectable concentrations of the analyte at less than ten times (10x) the concentration found in the blank AND the analyte was detected above one-half the reporting limit (or above the reporting limit for common lab contaminants) in the associated method blank.
- Concentration of analyte was quantified from diluted analysis. Flag only applies to field samples that have detectable concentrations of the analyte.
- E Concentration of analyte exceeds the range of the calibration curve and/or linear range of the instrument.
- The analysis of pH was performed beyond the regulatory-required holding time of 15 minutes from the time of sample collection.
- P The RPD between the results for the two columns exceeds the method-specified criteria.
- The quality control sample exceeds the associated acceptance criteria. Note: This flag is not applicable for matrix spike recoveries when the sample concentration is greater than 4x the spike added or for batch duplicate RPD when the sample concentrations are less than 5x the RDL. (Metals only.)
- R Analytical results are from sample re-analysis.
- ${\bf RE} \quad \text{-Analytical results are from sample re-extraction}.$
- J Estimated value. This represents an estimated concentration for Tentatively Identified Compounds (TICs).
- ND Not detected at the reported detection limit (RDL) for the sample.

Report Format: Data Usability Report



Project Name:NEW BEDFORD HARBORLab Number:L1005022Project Number:TO-0010Report Date:04/23/10

REFERENCES

1 Test Methods for Evaluating Solid Waste: Physical/Chemical Methods. EPA SW-846. Third Edition. Updates I - IIIA, 1997.

30 Standard Methods for the Examination of Water and Wastewater. APHA-AWWA-WPCF. 18th Edition. 1992.

LIMITATION OF LIABILITIES

Alpha Analytical performs services with reasonable care and diligence normal to the analytical testing laboratory industry. In the event of an error, the sole and exclusive responsibility of Alpha Woods Hole Labs shall be to re-perform the work at it's own expense. In no event shall Alpha Analytical be held liable for any incidental, consequential or special damages, including but not limited to, damages in any way connected with the use of, interpretation of, information or analysis provided by Alpha Woods Hole Labs.

We strongly urge our clients to comply with EPA protocol regarding sample volume, preservation, cooling, containers, sampling procedures, holding time and splitting of samples in the field.



Certificate/Approval Program Summary

Last revised December 15, 2009 - Mansfield Facility

The following list includes only those analytes/methods for which certification/approval is currently held. For a complete listing of analytes for the referenced methods, please contact your Alpha Customer Service Representative.

Connecticut Department of Public Health Certificate/Lab ID: PH-0141.

Wastewater/Non-Potable Water (Inorganic Parameters: pH, Turbidity, Conductivity, Alkalinity, Aluminum, Antimony, Arsenic, Barium, Beryllium, Boron, Cadmium, Calcium, Chromium, Cobalt, Copper, Iron, Lead, Magnesium, Manganese, Mercury, Molybdenum, Nickel, Potassium, Selenium, Silver, Sodium, Strontium, Thallium, Tin, Vanadium, Zinc, Total Residue (Solids), Total Suspended Solids (non-filterable), Total Cyanide. Organic Parameters: PCBs, Organochlorine Pesticides, Technical Chlordane, Toxaphene, Acid Extractables, Benzidines, Phthalate Esters, Nitrosamines, Nitroaromatics & Isophorone, PAHs, Haloethers, Chlorinated Hydrocarbons, Volatile Organics.)

Solid Waste/Soil (Inorganic Parameters: pH, Aluminum, Antimony, Arsenic, Barium, Beryllium, Cadmium, Calcium, Chromium, Hexavalent Chromium, Cobalt, Copper, Iron, Lead, Magnesium, Manganese, Mercury, Molybdenum, Nickel, Potassium, Selenium, Silver, Sodium, Thallium, Vanadium, Zinc, Total Organic Carbon, Total Cyanide, Corrosivity, TCLP 1311. Organic Parameters: PCBs, Organochlorine Pesticides, Technical Chlordane, Toxaphene, Volatile Organics, Acid Extractables, Benzidines, Phthalates, Nitrosamines, Nitroaromatics & Cyclic Ketones, PAHs, Haloethers, Chlorinated Hydrocarbons.)

Florida Department of Health Certificate/Lab ID: E87814. NELAP Accredited.

Non-Potable Water (Inorganic Parameters: SM2320B, EPA 120.1, SM2510B, EPA 245.1, EPA 150.1, EPA 160.2, SM2540D, EPA 335.2, SM2540G, EPA 180.1. Organic Parameters: EPA 625, 608.)

Solid & Chemical Materials (Inorganic Parameters: 6020, 7470, 7471, 9045, 9014. Organic Parameters: EPA 8260, 8270, 8082, 8081.)

Air & Emissions (EPA TO-15.)

Louisiana Department of Environmental Quality Certificate/Lab ID: 03090. NELAP Accredited.

Non-Potable Water (Inorganic Parameters: EPA 120.1, 150.1, 160.2, 180.1, 200.8, 245.1, 310.1, 335.2, 608, 625, 1631, 3010, 3015, 3020, 6020, 9010, 9014, 9040, SM2320B, 2510B, 2540D, 2540G, 4500CN-E, 4500H-B, Organic Parameters: EPA 3510, 3580, 3630, 3640, 3660, 3665, 5030, 8015 (mod), 3570, 8081, 8082, 8260, 8270,)

Solid & Chemical Materials (Inorganic Parameters: 6020, 7196, 7470, 7471, 7474, 9010, 9014, 9040, 9045, 9060. Organic Parameters: EPA 8015 (mod), EPA 3570, 1311, 3050, 3051, 3060, 3580, 3630, 3640, 3660, 3665, 5035, 8081, 8082, 8260, 8270.)

Biological Tissue (Inorganic Parameters: EPA 6020. Organic Parameters: EPA 3570, 3510, 3610, 3630, 3640, 8270.)

Maine Department of Human Services Certificate/Lab ID: MA0030.

Wastewater (Inorganic Parameters: EPA 120.1, 300.0, SM 2320, 2510B, 2540C, 2540D, EPA 245.1. Organic Parameters: 608, 624.)

Massachusetts Department of Environmental Protection Certificate/Lab ID: M-MA030.

Non-Potable Water (Inorganic Parameters: SM4500H+B. Organic Parameters: EPA 624.)

New Hampshire Department of Environmental Services Certificate/Lab ID: 2206. NELAP Accredited.

Non-Potable Water (Inorganic Parameters: EPA 200.8, 245.1, 1631E, 120.1, 150.1, 180.1, 310.1, 335.2, 160.2, SM2540D, 2540G, 4500CN-E, 4500H+B, 2320B, 2510B. Organic Parameters: EPA 625, 608.)

New Jersey Department of Environmental Protection Certificate/Lab ID: MA015. NELAP Accredited.

Non-Potable Water (<u>Inorganic Parameters</u>: SW-846 1312, 3010, 3020A, 3015, 6020, SM2320B, EPA 200.8, SM2540C, 2540D, 2540G, EPA 120.1, SM2510B, EPA 180.1, 245.1, 1631E, SW-846 9040B, 6020, 9010B, 9014 <u>Organic Parameters</u>: EPA 608, 625, SW-846 3510C, 3580A, 5030B, 3035L, 5035H, 3630C, 3640A, 3660B, 3665A, 8081A, 8082 8260B, 8270C)

Solid & Chemical Materials (Inorganic Parameters: SW-846 6020, 9010B, 9014, 1311, 1312, 3050B, 3051, 3060A, 7196A, 7470A, 7471A, 9045C, 9060. Organic Parameters: SW-846 3580A, 5030B, 3035L, 5035H, 3630C, 3640A, 3660B, 3665A, 8081A, 8082, 8260B, 8270C, 3570, 8015B.)

Atmospheric Organic Parameters (EPA TO-15)

Biological Tissue (Inorganic Parameters: SW-846 6020 Organic Parameters: SW-846 8270C, 3510C, 3570, 3610B, 3630C, 3640A)

New York Department of Health Certificate/Lab ID: 11627. NELAP Accredited.

Non-Potable Water (Inorganic Parameters: EPA 310.1, SM2320B, EPA 365.2, 160.1, EPA 160.2, SM2540D, EPA 200.8, 6020, 1631E, 245.1, 335.2, 9014, 150.1, 9040B, 120.1, SM2510B, EPA 376.2, 180.1, 9010B. Organic Parameters: EPA 624, 8260B, 8270C, 608, 8081A, 625, 8082, 3510C, 3511, 5030B.)

Solid & Hazardous Waste (Inorganic Parameters: EPA 9040B, 9045C, SW-846 Ch7 Sec 7.3, EPA 6020, 7196A, 7471A, 7474, 9014, 9040B, 9045C, 9010B. Organic Parameters: EPA 8260B, 8270C, 8081A, DRO 8015B, 8082, 1311, 3050B, 3580, 3050B, 3055, 3570, 3051, 5035, 5030B.)

Air & Emissions (EPA TO-15.)

Pennsylvania Department of Environmental Protection Certificate/Lab ID: 68-02089. NELAP Accredited.

Non-Potable Water (Organic Parameters: EPA 5030B, EPA 8260)

Rhode Island Department of Health Certificate/Lab ID: LAO00299. NELAP Accredited via LA-DEQ.

Refer to MA-DEP Certificate for Non-Potable Water.

Refer to LA-DEQ Certificate for Non-Potable Water.

Texas Commission of Environmental Quality Certificate/Lab ID: T104704419-08-TX. NELAP Accredited.

Solid & Chemical Materials (Inorganic Parameters: EPA 6020, 7470, 7471, 1311, 7196, 9014, 9040, 9045, 9060. Organic Parameters: EPA 8015, 8270, 8260, 8081, 8082.)

U.S. Army Corps of Engineers

Department of Defense Certificate/Lab ID: L2217.01.

Non-Potable Water (Inorganic Parameters: EPA 3005A,3020, 6020, 245.1, 245.7, 1631E, 7470A, 7474, 9014, 120.1, 9050A, 180.1, SM4500H-B, 2320B, 2510B, 2540D,9040. <u>Organic Parameters</u>: EPA 3510C, 5030B, 9010B, 624, 8260B, 8270C, 8270 Alk-PAH, 8082, 8081A, 8015 (SHC), 8015 (DRO).)

Solid & Hazardous Waste (Inorganic Parameters: EPA 1311, 1312,3051, 6020, 747A, 7474, 9045C,9060, SM 2540G, ASTM D422-63. Organic Parameters: EPA 3580, 3570, 3540C, 5035, 8260B, 8270C, 8270 Alk-PAH, 8082, 8081A, 8015 (SHC), 8015 (DRO).

Air & Emissions (EPA TO-15.)

Analytes Not Accredited by NELAP

Certification is not available by NELAP for the following analytes: 8270C: Biphenyl.

ALPHA	СНА	IN OF CU	STODY	PAGE	.of <u>5</u>	Date R	ec'd in Lai	o :	. * _ *	n .	ALPH	A Job#: L (00) 5022	}
WESTBORO, MA	MANSFIELD, MA		Information			Repoi	rt Informa	ation - Dat	a Deliver	ables	Billing	g Information	
TEL: 508-898-9220 FAX: 508-898-9193	TEL: 508-822-9300 FAX: 508-822-3288	Project N	ame: TOUBH	BILLIA	PAINT IN	□ FAX	Κ	M EMAIL	-		☐ Same	e as Client info PO #:	
Client Information			ocation: New B			Ø ADI		□ Add'l D					
Client: 11)000C	Hde 6nou	Project #	TO-0910	, .				uirements 	/Report L	.imits			·
Address: Q To	2chnology 1	Project M	anager: Dave	walsh		State (E	ed Progra	יש	Criter	ia			
F. Folio	with May	DEZC ALPHAC		V - 00.04 .		MA MC	D DDESI	MDTIVE C	EDTAINT	V CT	DEASON	IABLE CONFIDENCE PROTOC	OL 6
Phone: 50% -	540-8080	Turn-A	round Time					-					ULS
	540-1001					I.	□ No		•		Required?	r Protocols) Required?	
	h@wham.	tanda		(only confirmed if pre-a	pproved!)	1	7 8%	7 7	`	/ / -	/ /		
	ve been previously analyz		e:	Time:		MOGALY OF LYSIS	/ 3 /-	/ / /	' / /			SAMPLE HANDLING	O T A
	pecific Requireme		tection Limits:			 ₹/√	8)	• -//	-	///	/ / /	Filtration	Ĺ
level	III data	report a	nd anou	ect so	ecific	₹/a	\\\\\\\\\\\\\\\\\\\\\\\\\\\\\\\\\\\\\\	-/-/-	/ /	/ /	/ . / .	Done Not needed	#
I	III data	* dease h	anadenia	Le all	Campes		22.2	/ / /	' / /	/-	/ / /	│ │ │ □ Lab to do Preservation	B 0
		TT Product .]/&/	3/	' / /		-/ -/	/ / /	Lab to do (Please specify below)	Ţ
ALPHA Lab ID (Lab Use Only)	Sam	ple ID	Collection Date Tin	Sample Natrix	Sampler's Initials			/ /		/ /	1/ /-	Sample Specific Comments	E S
5022-1	EB-0496	10-01	4/6/10 164	15 SW	KGM	X						equip blank	2
2 4 4 4 4 4	S-10A-C00	01-0-05	4/7/10 08:	50 SE	KGM	X						Sample	1
3	S-10A-C09	b-4.5-0.9	4/7/10 08:	50 E	K6M	像×				Ì		archive	1
1. On the 1911 TO THE RESIDENCE OF THE	S-10A-COO		1 09:0				E KM					Sample	1
- + + + + + + + 5 +	l .	62-Ø.5-Ø.9	Ø9:	ØS	V							archive	1
	S-16A-C01	3-Ф-Ф.≤	Ø9:	2Φ		XX	W					sample	1
		D3-Φ.S-1.Φ	Ø9:	200	W	W X						archive	
· · · · · · · · · · · · · · · · · · ·	S-10A-C0		Ø9:			X W	E VX					Sample	1
9	· · · · · · · · · · · · · · · · · · ·	ФH-Ф,5-1.Ф	φ9:		¥	Kn ×						archive	3
	S-10A-cox		V Ø9:1			X						Sample	I
district the second second second	R QUESTIONS ABOVI	· · · · · · · · · · · · · · · · · · ·		Cont	ainer Type	AA						Please print clearly, legibly and c	om-
IC VOLUE E				Pi	eservative	KB						pletely. Samples can not be logo in and turnaround time clock will	ged ී
IS YOUR P	· ·	Relinqui	shed By:		te/Time		Recei	ved By:		Dat	e/Time	start until any ambiguities are res All samples submitted are subject	solved
MA MCP C	or CT RCP?	Kased on	Clar		0 1514		Dille	<u>t</u>			0 15145	Alpha's Terms and Conditions.	- 7
FORM NO: 01-01 (rev. 14-0	OCT-07)	1. Dillut		4-7-1	b 16:45	till	eysul	luan		1/7/	1016-47	See reverse side.	900

APHA	CHAIN O	F CUST	ODY PAG	<u> 2</u>	F 5	Date	Rec'd in I	.ab:		ALPHA	1 Job#: L 10050 22	
WESTBORO, MA	MANSFIELD, MA	Project Infor	mation			Re	port Infor	nation - Data De	eliverables	Billing	Information	
TEL: 508-898-9220 FAX: 508-898-9193	TEL: 508-822-9300 FAX: 508-822-3288	Project Name:	NBHENV. M	anitar	ina		FAX	EMAIL		☐ Same	as Client info PO #:	
Client Information			New Bedf			Œ	ADEx	☐ Add'l Delive	rables		*	
Client: 14,000	Hde Group		0-0010			Regu	ulatory Re	equirements/Re	oort Limits			
	Technology Park Dr			alsh		State	Fed Prog	ram	Criteria			
F. Fah	mouth MA 02536	ALPHA Quote #		-0311		MAR	MCD DDE	SUMPTIVE CEPT	AINTY CT	PEASON	ABLE CONFIDENCE PROTO	COLÉ
	540-8080	Turn-Around	d Time			-,	A CONTRACTOR					COLS
	Sto-100	-	a sale was a	•		. □.Y □ Y	***			•	rotocols) Required?	
	W.	□ Standard	RUSH (only cont	firmed if pre-appr	oved!)		1 ~ /		7 7 7	/ /		
	Ish @ whg p. con e been previously analyzed by Alpha	Date Due:	. Ti	ime:			\$ 50		/ / / .		SAMPLE HANDLING	T A
	pecific Requirements/Com	⊥ ments/Detectio	on Limits:			ANALYER		/ - / 1/ 1/1	- / - /	/ / /	Filtration	
1,0005	II data report	★ 1.5 × 60 × 60	A CONTRACTOR	. ** * . *		₹/	3/ 3/	/	`/	' / / ,	/ Not needed	; #
	CT SPECIFIC ES			* .		/.	£/5/		/ / /:		│ □ Lab to do │ Preservation	0
ALPHA Lab ID	a specific E.		Collection	Sample	Sampler's	\\ \	95 A 18 1	/ / / /		/ / / //	Lab to do (Please specify below)	Ţ
(Lab Use Only)	Sample ID	Dat		Matrix	Initials						Sample Specific Comments	E S
5022-11	S-10A-COOS-0.5	-1.p 4 /7	1009:45	SE	KGM		X				archive	1
	S-16A-CO06-0	-OS 1	10:0S		V.	X					sample)
	S-10A-C096-9).5-1.¢	14:05				X				archive	J
	5-10A-COO7-O-	05	10.25			X					sample	1
	S-10A-c007-0.8	5-1-\$	19:25				X				archive	$\Box i$
	S-10A-C008-0	-Φ. 5	10:50			X					Sample	J
	S-10A-COOB-0	5-1,0	10:50				X				archive)
	S-10A-C009-0	D-Ø.5	$ 1 1 \phi$			メ					sample)
	3-10A-C009-P.	S-1.0	11.1ϕ				X				archive)
	S-10A-C007-0-	asred ,	10:40	$\sqrt{}$	1	X					sample	j
PLEASE ANSWER	QUESTIONS ABOVE!			Contail	ner Type	A	A				Please print clearly, legibly and	
IS YOUR PI	POJECT -			Pres	servative	A	A				pletely. Samples can not be log in and turnaround time clock wi	
MA MCP of	Λ.	Relinquished B		1	Time	6	Rec	eived By:		ite/Time	start until any ambiguities are re All samples submitted are subje	
IVIA IVICE OF	I CIRCE!	In The	cas	4710	15:45	5	- Stelly	et Ilivan		15:45	Alpha's Terms and Conditions.	ď
FORM NO: 01-01 (rev. 14-00	CT-07)	Sure		4-1-10	ערישן	100	ceev su	seuau_	7/7//	016:45	See reverse side.	9

ZAPHA	CHAIN	OF CUS	STODY P	AGE 3	of <u>5</u>	Date F	Rec'd in L	ab:		100	ALPHA	Job#: L10) 5072	
WESTBORO, MA	MANSFIELD, MA	Project I	nformation			Repo	rt Inforn	nation - Da	ta Deliverab	les	Billing	Information	
TEL: 508-898-9220 FAX: 508-898-9193	TEL: 508-822-9300 FAX: 508-822-3288	Project Nar	me: NBH Envi	ronment	al	□ FA		₩ EMAIL		Ţ	☐ Same as Client info PO #:		
Client Information	on	Project Loc	cation: New Be	monitor	Ing MA	KAC		´□ Add'l □					
Client: woods	Hose Group		TO-0014)	1-9/1				Report Lin	nits			
Address: 81 Te	Hove Group chindogy Park oxth MA 0253	Project Mai	nager: Dave U			State	ed Progr	am	Criteria	•			
E. Falmo	WH MA 0253	ALPHA Qu	ote #:			MA MO	CP PRES	UMPTIVE (ERTAINTY	- CT RE	EASONA	ABLE CONFIDENCE PROTO	OCOLS
	540-8080		ound Time			☐ Ye	s 🗆 No	Are MCP	Analytical Me	thods Re	equired?		
	540-1001	Standard	I □ RUSH (only	***		☐ Ye	s □ No	Are CT R	CP (Reasonal	ble Confi	idence Pr	rotocols) Required?	
Other Project S	showngrp. converted by the been previously analyzed by pecific Requirements. I III dota	Date Due: /Comments/Dete		Time:	proved!)	ANALYSIS	16 68 8 8 8 8 8 8 8 8 8 8 8 8 8 8 8 8 8	/				SAMPLE HANDLING Filtration Done Not needed Lab to do	T O T A L #
ALPHA Lab ID (Lab Use Only)	bject specif		Collection Date Time	Sample Matrix	Sampler's	NOVA /E ANALY	9. 70 9. 10 10 10 10 10 10 10 10 10 10 10 10 10 1	///	$^{\prime}$ ////	///		Preservation Lab to do (Please specify below) Sample Specific Comments	0 T T L
	S-10A-C007-	- 0,5-100=D			EGM	۵				11		archive	1
J - VII-	S-10A-COID		11:25	-	1	X						Sample	1
Ten						. >	,		-	+-+		archive	!
	S-10A-COID		11:25						-		-		\dashv
	S-10A-C011		11:35			X						sample	
	S-10A- C211		11:35			X	$\downarrow \downarrow$					archive	1
A	S-10A-C02		11:50			X						Sample	_ 1
-0/	S-10A-CD12		11:50	<u> </u>		X						archive	1_
	S-10A- CO13-	-Ø-Ø.S	12:00	<u> </u>		X						sample	
29	S-10A-C013	5-4.5-1.0	12:00			>	<					archive	1
30	S-10A-C014	O-O.S	V 12:15		V	X						Sample	11
PLEASE ANSWER	QUESTIONS ABOVE!			Conta	ainer Type eservative	AAA				Deta/T		Please print clearly, legibly an pletely. Samples can not be kein and turnaround time clock we start until any ambiguities are	ogged will not
	or CT RCP?	Relinquist Lillent	Cer	4/7/1	e/Time o 15:45 6!45	Ele	Teller	eived By: F Elivan	- 4	<i>4/19 1</i>	ime 5:45 16:48	start until any ambiguities are All samples submitted are sub Alpha's Terms and Conditions See reverse side.	ject to

CHAIN O	F CUSTO)Y	4GE_4	of <u>5</u>	Dat	e Rec'd in	Lab:	¥ ·		ALPI	HA Job#: L1005027	
WESTBORO, MA MANSFIELD, MA	Project Informati	ion			Re	port Info	rmatior	ı - Data D	eliverabl	les Billir	ng Information	
TEL: 508-898-9220 TEL: 508-822-9300 FAX: 508-898-9193 FAX: 508-822-3288	Project Name: NB	t Env. h	nanitov	inq		FAX		EMAIL		□ Sam	ne as Client info PO #:	
Client Information	. \	ADEx		Add'l Delive								
Client: Woods Hole Grap	Project #: 10-			1	Reg			ments/Re				· ·
Address: 81 Technology Park Dr.	Project Manager: [<u>`</u>	State	e Æd Pro	gram	<u>)</u>	Criteria			{
Address: 81 Technology Park Dr. E. Falmouth, MA 02536	ALPHA Quote #:		, r		MA	MCP PRE	SUMP	TIVE CER	TAINTY -	- CT REASO	NABLE CONFIDENCE PROTOCO	OLS
Phone: 508 - 540 - 8080	Turn-Around Tin	ne				Yes □ N	lo Are	MCP Ana	lytical Met	hods Required	d?	
Fax: 508 - 540 - 1001	Standard □	- FILICILI	V			Yes □ N		CT RCP (Reasonab	le Confidence	Protocols) Required?	
Email: dwalsh@whgrp.com		RUSH (only o	•	proved!)	1	60 / 0X	//	, /, /	77	/ :		T
☐ These samples have been previously analyzed by Alpha	- Date Due:		Time:		ANA	80 S	/ 4.4.	/ · / /	/ / ,	/	SAMPLE HANDLING	T A
Other Project Specific Requirements/Com	and the second s	mits:	and an experience		Ž	/39/	/ / /-		-		/	#
Level III data repo					4	(2.)	/ /				/ ☐ Not needed ☐ Lab to do	В
project specific	, EDD					2418 to	/ /	///	///	/ / / ,	/ Preservation ☐ Lab to do	O T T
ALPHA Lab ID Sample ID		ection	Sample	Sampler's	1/3	9/4/8 9/4/18	//	_ / ` /		-/ / /	(Please specify below)	L E
(Lab Ose Olly)	Date	Time	Matrix SE	Initials	1		/ / /	+ +	1 /		Sample Specific Comments	3
5022-31 S-10A-CO14-0.5				KGM	1	\times					archive	\mathbb{H}
32 S-10A-COIS-O		12:55	- I		X				-		Sample	1
33 S-10A-COIS-0.		12:55				×					archive	
3/ S-1A-CO16-0	5-DS	13:05			\times						sample	
35 S-10A-CA16-O.	5-1.0	13:05				X					archive	
-32-34 S-10A-CDIS-D-D	5 MSMSD	12:55			X						MSMSD Sample	1
37 S-10A-CO17-0.		13:15			X						sample	7
3 S-10A-C017-0		13:15				X					archive	
-37 30 S-1 PA- CO17-0-0		13:15			Х						MSMSD Sample	
1	1 1/2	13:25	1								Sample	
ΨΟ S-IΦA - CΦI8 - Φ PLEASE ANSWER QUESTIONS ABOVE!	Ψ.Δ	15.43	-	pinor Type	^	4					and the second s	<u>'</u>
FLEASE ANSWER QUESTIONS ABOVE:		-		ainer Type eservative	A	A					Please print clearly, legibly and concepted pletely. Samples can not be logger	ed ∰
IS YOUR PROJECT	Relinquished By:	<u> </u>		e/Time		Re Re	eceived E	By:		Date/Time	in and turnaround time clock will r start until any ambiguities are res	olved
MA MCP or CT RCP?	Doga	5		10 15:4		Lille	x		4	7/10 15145	All samples submitted are subject Alpha's Terms and Conditions.	- 7
FORM NO: 01-01 (rev. 14-OCT-07)	Sillent	-	4-7-1	0/6145	10	leev,	Sulle	wan	4/	7/10/6:4	See reverse side.	Page

7

The second

ALPHA	CHAIN C	F CU	STO	DY PA	GE 5	OF 5	Dat	te Rec'	d in Lat):		*	1	AL	РНА	Job#:4005022	
WESTBORO, MA	MANSFIELD, MA	Project	Informa	ation			Report Information - Data Deliverables							Billing Information			
TEL: 508-898-9220 FAX: 508-898-9193	TEL: 508-822-9300 FAX: 508-822-3288	Project N	lame: N	BH Env.	monit	oring								□s	Same as Client info PO #:		
Client Information	New Bea	_		ADEx 🖸 Add'l Deliverables													
Client: Woods Hole Group Project #: TO-pold										uireme	nts/Re _l	oort Li	nits				
Address: 81 Tec	Project N	Project Manager: Dave walsh						State (Fed Program) Criteria									
	14h, MA 02536			y 00 -0 0 0 0 0 0 0 0 0 0 0 0 0 0 0 0 0			МΔ	MCP	PRESU	MPTIV	E CEDI	TAINITY	- CT	REAS	SONA	BLE CONFIDENCE PROTOC	OLS.
Phone: 508 -	12.5 S	Turn-Around Time						iN⊒CC ⊒ Ño			tical Me				TOTO TOTO TOTO TOTO TOTO TOTO TOTO TOT	OLS,	
	540-1001				rise .			Yes				•		•		otocols) Required?	
	Ish@wharp.com	Standa	ard .	☐ RUSH (only o	onfirmed if pre-a	approved!)		1	<u>a</u>	7 7	7	/ /	/.	7	/ /	, , , , , , , , , , , , , , , , , , ,	Ţ
	ve been previously analyzed by Alph	Date Du	e:		Time:		ANALL	PCB (5/1	/ /	. / /	/ /		/./	' .	SAMPLE HANDLING	O T A
	pecific Requirements/Cor		etection	Limits:	:		Ž	3	/ · · /	* 1/12	/···/	/ /	/ ./	/ /	/.	/ Filtration	Ĺ
Level III data report							\ ₹		λ	///	/ · / · · ·	/ /		/ ,	/ /	/ Done Done Not needed	#
_	wilch specific	1			-			84/8	3/8	/ /	/ /	/ / .	/.	/ /	- /	│ □ Lab to do Preservation	B 0 T
ALPHA Lab ID	10)00,100,00		,	llection	Sample	Camalada	$\frac{1}{2}$	\$/\$) /		/ /		/		. /	Lab to do (Please specify below)	T L
(Lab Use Only)	Sample ID		Date	Time	Matrix	Sampler's Initials	² / <	3/0/							/ /	Sample Specific Comments	E S
3022-41	5-10A-C018-0.5	- J.Φ	4/7/10	13:25	SE	KCM		X								archive	1
1	S-10A-C019-0	5-05	γ,	13:35	. [.		X	:								Sample	(
The state of the s	S-10A-C019-4			13:35				X								archive	
1. 化公司 医乳基电池 电对	S HA COLAK												_				
	S-10A-C020			13:45			X							1-1		sample	
	S-10A-C020-			13:45				V							_	archive -	1
	S-10A-C021-0			14:00			X		+	+	-				-+	Sample	1
	S-10A-C021-0			14:00			1	X					-		-	archive	1
	5 171. 3221 4			17.00				/-								Deformed	
					1												
			Y														+
PLEASE ANSWER	R QUESTIONS ABOVE!					tainer Type	A	A								Please print clearly, legibly and o	
IS YOUR P	ROJECT -					reservative	A	A						لبل		pletely. Samples can not be logg in and turnaround time clock will	not 🖫
1	or CT RCP?	Relinqu	ished By:			te/Time	0	20.	Receiv	red By:			1 1.	e/Time		start until any ambiguities are res All samples submitted are subject	ct to ෆ්
		Jullen	ruce T		4-7-11	10 15:4	}		Caul Sund	u DO	iva			10/6		Alpha's Terms and Conditions. See reverse side.	Page 1
FORM NO: 01-01 (rev. 14-0	OCT-07)						1-6										0